

## ROCKWALL CITY COUNCIL REGULAR MEETING Tuesday, September 06, 2022 - 5:00 PM City Hall Council Chambers - 385 Goliad St., Rockwall, TX 75087

#### I. Call Public Meeting to Order

#### II. Executive Session.

The City of Rockwall City Council will Recess into Executive Session to discuss the following matter as authorized by Chapter 551 of the Texas Government Code:

- 1. Discussion regarding amendment(s) to 'Agreement for Professional Services & Employment as City Manager,' pursuant to Section 551.074 (Personnel Matters).
- 2. Discussion regarding (re)appointments to city regulatory boards and commissions, pursuant to Section, §551.074 (Personnel Matters).
- **3.** Discussion regarding possible purchase of real property in the vicinity of the downtown area, pursuant to Section §551.072 (Real Property) and Section §551.071 (Consultation with Attorney).
- **4.** Discussion regarding possible purchase of real property in the vicinity of SH-205, generally located near Mims Road, pursuant to Section §551.072 (Real Property) and Section §551.071 (Consultation with Attorney).
- **5.** Discussion regarding Economic Development prospects, projects, and/or incentives pursuant to Section 551.087 (Economic Development).

#### III. Adjourn Executive Session

- IV. Reconvene Public Meeting (6:00 P.M.)
- V. Invocation and Pledge of Allegiance Councilmember Campbell
- VI. Open Forum

This is a time for anyone to address the Council and public on any topic not already listed on the agenda or set for a public hearing. Per Council policy, public comments should be limited to three minutes out of respect for other citizens' time. If you have a topic that warrants longer time, please contact the City Secretary at kteague@rockwall.com to be placed on the Agenda during the "Appointment Items" portion of the meeting. This will allow your topic to be provided sufficient time for discussion and will permit proper notice to be given to the public. On topics raised during Open Forum, please know Council is not permitted to respond to your comments during the meeting since the topic has not been specifically listed on the agenda (the Texas Open Meetings Act requires that topics of discussion/deliberation be posted on an agenda not less than 72 hours in advance of the Council meeting). This, in part, is so that other citizens who may have the same concern may also be involved in the discussion.

VII. Take any Action as a Result of Executive Session

#### VIII. Consent Agenda

These agenda items are routine/administrative in nature, have previously been discussed at a prior City Council meeting, and/or they do not warrant Council deliberation. If you would like to discuss one of these items, please let the City Secretary know before the meeting starts so that you may speak during "Open Forum."

- **1.** Consider approval of the minutes from the August 15, 2022, regular city council meeting, and take any action necessary.
- **2.** Consider approval of the minutes from the August 25, 2022 Special (Budget Work Session) Council Meeting, and take any action necessary.

- 3. Z2022-036 Consider a request by David Scott and Christine Fischer for the approval of an ordinance for a <u>Specific Use Permit (SUP</u>) allowing an <u>Agricultural Accessory Building</u> on a ten (10) acre parcel of land identified as Lot 2, Block A, Breezy Hill Lane Addition, City of Rockwall, Rockwall County, Texas, zoned Agricultural (AG) District, generally located at the terminus of Breezy Hill Lane, and take any action necessary (2nd Reading).
- 4. Z2022-037 Consider a request by Ryan Joyce on Michael Joyce Properties on behalf of Bill Bricker of Columbia Development Company for the approval of an ordinance for a *Zoning Change* from an Agricultural (AG) District, Two-Family (2F) District and Light Industrial (LI) District to a Planned Development District for Single-Family 8.4 (SF-8.4) District land uses on a 65.309-acre tract of land identified as the Oak Creek Subdivision; Tract 6 of the G. W. Redlin Survey, Abstract No. 183; and being portions of Tracts 1 & 6-1 of the G. W. Redlin Survey, Abstract No. 183, City of Rockwall, Rockwall County, Texas, zoned Agricultural (AG) District, Two-Family (2F) District and Light Industrial (LI) District, situated within the SH-205 By-Pass Overlay (SH-205 BY-OV) District, generally bounded by John King Boulevard, E. Williams Street, E. Washington Street, and Harry Myers Park, and take any action necessary (2nd Reading).
- 5. P2022-038 Consider a request by Bill Bricker of Columbia Extrusion Corporation for the approval of a <u>Conveyance Plat</u> for Lot 1, Block A, Park Station Addition being a 16.26-acre tract of land identified as a Lot 1, Block 1, Indalloy Addition and Tract 31 of the R. Ballard Survey, Abstract No. 29, City of Rockwall, Rockwall County, Texas, zoned Planned Development District 87 (PD-87) for Single-Family 10 (SF-10) District, General Retail (GR) District and Light Industrial (LI) District land uses, located on the southside of E. Washington Street east of the intersection of Park Place Boulevard and E. Washington Street, and take any action necessary.

#### IX. Appointment Items

1. Appointment with resident Tim Herriage to hear concerns related to the composition (board membership) of the City's Historic Preservation Advisory Board (HPAB), and take any action necessary.

#### X. Public Hearing Items

If you would like to speak regarding an item listed below, please turn in a (yellow) "Request to Address City Council" form to the City Secretary either before the meeting or as you approach the podium. The Mayor or Mayor Pro Tem will call upon you to come forth at the proper time. Please limit your comments to no more than three minutes.

1. Hold a public hearing to receive comments regarding the Proposed FY2023 City of Rockwall Budget and tax rate, and take any action necessary.

#### XI. Action Items

If your comments are regarding an agenda item below, you are asked to come forth and do so during the 'Open Forum' portion of the meeting (please limit to 3 minutes or less). Please turn in a (yellow) 'Request to Address City Council' form to the City Secretary either before the meeting or as you approach the podium.

- Z2022-038 Discuss and consider a request by Ryan Joyce on Michael Joyce Properties on behalf of Mike Peoples for the approval of an ordinance for a *Zoning\_Change* amending Planned Development District 93 (PD-93) [Ordinance No. 22-22] to incorporate a 21.83-acre tract of land into the existing 93.97-acre tract of land being identified as Tract 4-01 of the M. B. Jones Survey, Abstract No. 122 and Tracts 13 & 25 and a portion of Tracts 10-02, 10-03, 25-1 & 26 of the W. M. Dalton Survey, Abstract No. 72, City of Rockwall, Rockwall County, Texas, zoned Agricultural (AG) District and Planned Development District 93 (PD-93) for Single-Family 10 (DF-10) District land uses, situated within the SH-66 Overlay (SH-66 OV) District, located south of the intersection of Cornelius Road and FM-1141, and take any action necessary (2nd Reading).
- 2. Discuss and consider appointments to the city's Youth Advisory Council (YAC), and take any action necessary.
- **3.** Discuss and consider (re)appointments to non-regulatory city boards and commissions, and take any action necessary.
- XII. City Manager's Report, Departmental Reports and related discussions pertaining to current city activities, upcoming meetings, future legislative activities, and other related matters.

- 1. Building Inspections Department Monthly Report July 2022
- 2. Fire Department Monthly Report July 2022
- 3. Parks & Recreation Department Monthly Report July 2022
- 4. Police Department Monthly Report July 2022
- 5. Sales Tax Historical Comparison
- 6. Water Consumption Historical Statistics

#### XIII. Executive Session.

## The City of Rockwall City Council will Recess into Executive Session to discuss the following matter as authorized by Chapter 551 of the Texas Government Code:

- 1. Discussion regarding amendment(s) to 'Agreement for Professional Services & Employment as City Manager,' pursuant to Section 551.074 (Personnel Matters).
- 2. Discussion regarding (re)appointments to city regulatory boards and commissions, pursuant to Section, §551.074 (Personnel Matters).
- **3.** Discussion regarding possible purchase of real property in the vicinity of the downtown area, pursuant to Section §551.072 (Real Property) and Section §551.071 (Consultation with Attorney).
- 4. Discussion regarding possible purchase of real property in the vicinity of SH-205, generally located near Mims Road, pursuant to Section §551.072 (Real Property) and Section §551.071 (Consultation with Attorney).
- **5.** Discussion regarding Economic Development prospects, projects, and/or incentives pursuant to Section 551.087 (Economic Development).

## XIV. Reconvene Public Meeting & Take Any Action as Result of Executive Session

#### XV. Adjournment

This facility is wheelchair accessible and accessible parking spaces are available. Request for accommodations or interpretive services must be made 48 hours prior to this meeting. Please contact the City Secretary's Office at (972) 771-7700 or FAX (972) 771-7727 for further information.

The City of Rockwall City Council reserves the right to adjourn into executive session at any time to discuss any of the matters listed on the agenda above, as authorized by Texas Government Code ¶ 551.071 (Consultation with Attorney) ¶ 551.072 (Deliberations about Real Property) ¶ 551.074 (Personnel Matters) and ¶ 551.087 (Economic Development)

I, Kristy Teague, City Secretary for the City of Rockwall, Texas, do hereby certify that this Agenda was posted at City Hall, in a place readily accessible to the general public at all times, on the 2nd day of Sept., 2022 at 4:00 p.m. and remained so posted for at least 72 continuous hours preceding the scheduled time of said meeting.

Kristy Teague, City Secretary or Margaret Delaney, Asst. to the City Sect. **Date Removed** 



## ROCKWALL CITY COUNCIL REGULAR MEETING Monday, August 15, 2022 - 5:00 PM City Hall Council Chambers - 385 Goliad St., Rockwall, TX 75087

## I. CALL PUBLIC MEETING TO ORDER

Mayor Kevin Fowler called the meeting to order at 5:00 p.m. Present were Mayor Kevin Fowler, Mayor Pro Tem Trace Johannesen, and Council Members Clarence Jorif, Dana Macalik, Anna Campbell, Bennie Daniels and Mark Moeller. Also present were City Manager Mary Smith and City Attorney Frank Garza. Assistant City Manager Joey Boyd was absent from the meeting.

Mayor Fowler read the below listed discussion items into the public record before recessing the meeting to go into Ex. Session at 5:01 p.m.

#### **II. EXECUTIVE SESSION.**

THE CITY OF ROCKWALL CITY COUNCIL WILL RECESS INTO EXECUTIVE SESSION TO DISCUSS THE FOLLOWING MATTER AS AUTHORIZED BY CHAPTER 551 OF THE TEXAS GOVERNMENT CODE:

- 1. Discussion regarding City Manager employee evaluation, pursuant to Section 551.074 (Personnel Matters).
- 2. Discussion regarding appointment assignments for city council subcommittees and board liaisons, pursuant to Section, §551.074 (Personnel Matters)
- **3.** Discussion regarding (re)appointments to city regulatory boards and commissions, including conducting applicant interviews, pursuant to Section, §551.074 (Personnel Matters)
- **III. ADJOURN EXECUTIVE SESSION**

## Council adjourned from Ex. Session at 5:58 p.m.

IV. RECONVENE PUBLIC MEETING (6:00 P.M.)

## Mayor Fowler reconvened the public meeting at 6:00 p.m. with all seven council members being present.

V. INVOCATION AND PLEDGE OF ALLEGIANCE - MAYOR FOWLER

Mayor Fowler delivered the invocation and led the Pledge of Allegiance.

- VI. PROCLAMATIONS / AWARDS / RECOGNITIONS
  - 1. Full Metal Jackets (Rockwall High School Robotics Team) Celebration Day

Mayor Fowler called for high school students who are members of this team, each of whom briefly introduced themselves. Fowler then read and presented them with a proclamation, celebrating some of the team's recent accomplishments and contributions.

VII. OPEN FORUM

Mayor Fowler explained how Open Forum is conducted, asking if anyone would like to come forth and speak at this time.

#### VIII. TAKE ANY ACTION AS A RESULT OF EXECUTIVE SESSION

No action was taken at this time; however, the mayor indicated they will reconvene at the end of this public meeting agenda.

#### IX. CONSENT AGENDA

- 1. Consider approval of the minutes from the August 1, 2022 regular city council meeting, and take any action necessary.
- 2. Z2022-034 Consider a request by Kevin Harrell of the Skorburg Company on behalf of Larry Hance of R & R Investments for the approval of an ordinance for a *Zoning Change* from an Agricultural (AG) District to a Planned Development District for Single-Family 10 (SF-10) District land uses on a 85.63-acre tract of land identified as Tracts 2-01, 2- 04, 2-05 & 2-06 of the P. B. Harrison Survey, Abstract No. 97, City of Rockwall, Rockwall County, Texas, zoned Agricultural (AG) District, situated within the SH-205 By-Pass Overlay (SH-205 BY OV) District, generally located at the southwest corner of the intersection of Hays Road and John King Boulevard, and take any action necessary (2nd Reading).
- **3.** Consider authorizing the City Manager to execute a one-year contract with three 1-year renewal options with ZT Baseball Nation LP to supply umpires for Leon Tuttle RBSL Spring, Summer, and Fall baseball and softball seasons annually to be funded by the Recreation Development Fund, and take any action necessary.
- 4. Consider authorizing the City Manager to execute a one-year contract with three 1-year renewal options with ZT Baseball Nation LP to host Fall and Spring baseball tournaments at Leon Tuttle Athletic Complex, and take any action necessary.
- 5. Consider authorizing the City Manager to execute a one-year contract with three 1-year renewal options with Illumination Firework to provide our July 4<sup>th</sup> Firework Special Event at Harry Myers Park annually to be funded by the General Fund, and take any action necessary.
- **6.** Consider an ordinance approving a negotiated settlement between the Atmos Cities Steering Committee and Atmos Energy Corporation, Mid-Tex Division regarding the 2022 Rate Review Mechanism filing, adopting tariffs as part of the settlement, and take any action necessary.
- 7. P2022-034 Consider a request by Bill Bricker of Columbia Development Company for the approval of a *Final Plat* for Lots 1-5, Block E, Park Place, Phase IV Addition being a 1.286-acre tract of land identified as Lot 2, Block E, Park Place, Phase III Addition and Tracts 53 & 35 of the R. Ballard Survey, Abstract No. 29, City of Rockwall, Rockwall County, Texas, zoned Planned Development District 57 (PD-57) for Single-Family 7 (SF-7) and Residential-Office (RO) District land uses, located at the northeast corner of the intersection of T. L. Townsend Drive and Park Place Boulevard, and take any action necessary.
- **8.** Consider authorizing the City Manager to execute an Interlocal Agreement with Rockwall Independent School District for School Resource Officer services for school calendar year 2022-2023, and take any action necessary.

Councilmember Macalik moved to approve the entire Consent Agenda (#s 1, 2, 3, 4, 5, 6, 7, and 8). Councilmember Jorif seconded the motion. The ordinance captions were read as follows:

## CITY OF ROCKWALL ORDINANCE NO. <u>22-44</u>

AN ORDINANCE OF THE CITY COUNCIL OF THE CITY OF ROCKWALL, TEXAS, AMENDING THE UNIFIED DEVELOPMENT CODE [ORDINANCE NO. 20-02] OF THE CITY OF ROCKWALL, AS HERETOFORE AMENDED, SO AS TO CHANGE THE ZONING FROM AN AGRICULTURAL (AG) DISTRICT TO PLANNED DEVELOPMENT DISTRICT 96 (PD-96) FOR SINGLE-FAMILY 10 (SF-10) DISTRICT LAND USES ON THE SUBJECT PROPERTY, BEING A 85.63-ACRE TRACT OF LAND IDENTIFIED AS TRACTS 2-01, 2-04, 2-05 & 2-06 OF THE P. B. HARRISON SURVEY, ABSTRACT NO. 97, CITY OF ROCKWALL, ROCKWALL COUNTY, TEXAS AND MORE FULLY DESCRIBED HEREIN BY EXHIBIT 'A' AND DEPICTED HEREIN BY *EXHIBIT 'B'*; PROVIDING FOR SPECIAL CONDITIONS; PROVIDING FOR A PENALTY OF FINE NOT TO EXCEED THE SUM OF TWO THOUSAND DOLLARS (\$2,000.00) FOR EACH OFFENSE; PROVIDING FOR A SEVERABILITY CLAUSE; PROVIDING FOR A REPEALER CLAUSE; PROVIDING FOR AN EFFECTIVE DATE.

## CITY OF ROCKWALL ORDINANCE NO. <u>22-43</u>

AN ORDINANCE OF THE CITY COUNCIL OF THE CITY OF ROCKWALL. TEXAS, APPROVING A NEGOTIATED SETTLEMENT BETWEEN THE ATMOS CITIES STEERING COMMITTEE ("ACSC") AND ATMOS ENERGY CORP., MID-TEX DIVISION REGARDING THE COMPANY'S 2022 RATE **REVIEW MECHANISM FILING; DECLARING EXISTING RATES TO BE** TARIFFS REFLECT UNREASONABLE: ADOPTING THAT RATE ADJUSTMENTS CONSISTENT WITH THE NEGOTIATED SETTLEMENT; FINDING THE RATES TO BE SET BY THE ATTACHED SETTLEMENT TARIFFS TO BE JUST AND REASONABLE AND IN THE PUBLIC INTEREST; APPROVING AN ATTACHMENT ESTABLISHING A BENCHMARK FOR PENSIONS AND RETIREE MEDICAL BENEFITS; REQUIRING THE COMPANY TO REIMBURSE ACSC'S REASONABLE RATEMAKING EXPENSES; DETERMINING THAT THIS ORDINANCE WAS PASSED IN ACCORDANCE WITH THE REQUIREMENTS OF THE TEXAS OPEN MEETINGS ACT: ADOPTING A SAVINGS CLAUSE; DECLARING AN EFFECTIVE DATE; AND REQUIRING DELIVERY OF THIS ORDINANCE TO THE COMPANY AND THE ACSC'S LEGAL COUNSEL.

## The motion passed by a vote of 7 ayes to 0 nays.

## X. APPOINTMENT ITEMS

1. Appointment with Planning & Zoning Commission representative to discuss and answer any questions regarding planning-related cases on the agenda.

## No one from the P&Z Commission was present. So this agenda item was not addressed.

- XI. PUBLIC HEARING ITEMS
  - Z2022-035 Hold a public hearing to discuss and consider a request by Dub Douphrate of Douphrate and Associates on behalf of Bill Bricker of Columbia Development Company, LLC for the approval of an ordinance for a <u>Zoning</u> <u>Change</u> amending Planned Development District 87 (PD-87) [Ordinance No. 18-46] being a 16.26-acre tract of land identified as a Lot 1, Block 1, Indalloy Addition and Tract 31 of the R. Ballard Survey, Abstract No. 29, City of Rockwall, Rockwall County, Texas, zoned Planned Development District 87 (PD-87) for Single-Family 10 (SF-10) District, General Retail (GR) District and Light Industrial (LI) District land uses, located on the southside of E. Washington Street east of the intersection of Park Place Boulevard and E. Washington Street, and take any action necessary (1st Reading).

Mr. Miller shared that staff has been contacted by this applicant, and the applicant has submitted a request to withdraw this case at this time. Mayor Fowler moved to accept the applicant's request to withdraw the case. Councilmember Jorif seconded the motion. The motion passed by a vote of 7 ayes to 0 nays. Mr. Miller shared that the applicant will now be able to resubmit a new case, if he so chooses.

Z2022-036 - Hold a public hearing to discuss and consider a request by David Scott and Christine Fischer for the approval of an ordinance for a <u>Specific Use Permit (SUP)</u> allowing an Agricultural Accessory Building on a ten (10) acre parcel of land identified as Lot 2, Block A, Breezy Hill Lane Addition, City of Rockwall, Rockwall County, Texas, zoned Agricultural (AG) District, generally located at the terminus of Breezy Hill Lane, and take any action necessary (1st Reading).

Ryan Miller, City's Planning Director, provided background information related to this agenda item. Back in July, the City Council granted proper permissions that will allow for a single-family home to be constructed by the property owner on this 10 acres. The applicant is now proposing to build an agricultural accessory building that he plans to utilize to store agricultural equipment. Notices were sent out to adjacent land and property owners within 500' of the property, and no notices were received back by staff. In addition, nearby HOAs were also notified. The Planning & Zoning Commission has recommended approval of this item to the City Council based on the meeting they held on August 9.

Mayor Fowler opened the public hearing, but no one wanted to speak, so he closed the public hearing.

Councilmember Moeller moved to approve Z2022-036. Councilmember Daniels seconded the motion. The ordinance caption was read as follows:

## CITY OF ROCKWALL ORDINANCE NO. <u>22-XX</u> SPECIFIC USE PERMIT NO. <u>S-XXX</u>

AN ORDINANCE OF THE CITY COUNCIL OF THE CITY OF ROCKWALL, TEXAS, AMENDING THE UNIFIED DEVELOPMENT CODE (UDC) [ORDINANCE NO. 20-02] OF THE CITY OF ROCKWALL, ROCKWALL COUNTY, TEXAS, AS PREVIOUSLY AMENDED, SO AS TO GRANT A SPECIFIC USE PERMIT (SUP) TO ALLOW AN *AGRICULTURAL ACCESSORY BUILDING* ON A TEN (10) ACRE PARCEL OF LAND, IDENTIFIED AS LOT 2, BLOCK A, BREEZY HILL ADDITION, CITY OF ROCKWALL, ROCKWALL COUNTY, TEXAS; AND MORE SPECIFICALLY DEPICTED AND DESCRIBED AND DEPICTED IN EXHIBIT 'A' OF THIS ORDINANCE; PROVIDING FOR SPECIAL CONDITIONS; PROVIDING FOR A PENALTY OF FINE NOT TO EXCEED THE SUM OF TWO THOUSAND DOLLARS (\$2,000.00) FOR EACH OFFENSE; PROVIDING FOR A SEVERABILITY CLAUSE; PROVIDING FOR A REPEALER CLAUSE; PROVIDING FOR AN EFFECTIVE DATE.

## The motion to approve passed by a vote of 7 ayes to nays.

3. Z2022-037 - Hold a public hearing to discuss and consider a request by Ryan Joyce on Michael Joyce Properties on behalf of Bill Bricker of Columbia Development Company for the approval of an ordinance for a <u>Zoning Change</u> from an Agricultural (AG) District, Two-Family (2F) District and Light Industrial (LI) District to a Planned Development District for Single-Family 8.4 (SF-8.4) District land uses on a 65.309-acre tract of land identified as the Oak Creek Subdivision; Tract 6 of the G. W. Redlin Survey, Abstract No. 183; and being portions of Tracts 1 & 6-1 of the G. W. Redlin Survey, Abstract No. 183, City of Rockwall, Rockwall County, Texas, zoned Agricultural (AG) District, Two-Family (2F) District and Light Industrial (LI) District, situated within the SH-205 By-Pass Overlay (SH-205 BY-OV) District, generally bounded by John King Boulevard, E. Williams Street, E. Washington Street, and Harry Myers Park, and take any action necessary (1st Reading).

Ryan Miller, Planning Director, provided background information concerning this agenda item. The applicant would like to rezone this property to allow for construction of a 144 lot single-family home subdivision that contains various lot sizes (*i.e.* [A] 41, 72' x 120' lots; [B] 75, 62' x 120' lots; and [C] 28,

52' x 120' lots). The homes will be between 2,400 and 2,500 square feet. Looking at the garage orientation proposed for the development, the applicant is requesting to allow all of the Type 'C' lots (i.e. the 52' x 120' lots) or a total of 19.40% of the 144 lots (equating to a total of 28 lots) to be orientated toward the street in a Front Entry garage configuration; however, the applicant is proposing to require an additional five (5) foot setback from the front facade of the home for Front Entry garage configurations, which will create a 25-foot separation from the garage to the front property line. The remaining garage doors will be oriented in a J-Swing (or a Traditional Swing) configuration or Recessed Entry configuration (i.e. where the garage door is situated a minimum of 20-feet behind the front facade). In addition, the applicant is proposing to incorporate upgraded finishes on all garage doors that include: [1] coach lighting, [2] carriage style hardware and lighting, [3] decorative wood doors or wood overlays on insulated metal doors, and [4] driveways that are constructed with ornamental stamped concrete brick pavers, stained finish, or salt finished. With regard to the proposed housing product, staff has incorporated anti-monotony and masonry standards into the proposed Planned Development District ordinance. Specifically, the ordinance will require a minimum of 90% masonry, and be subject to the City's upgraded anti-monotony standards; however, the Planned Development District ordinance will also incorporate provisions that allow up to 80% cementitous fiberboard utilized in a horizontal lap-siding, board-and-batten siding, or decorative pattern to allow a variation of materials throughout the subdivision. The following are some of the examples provided by the applicant showing horizontal lap-siding, board-and-batten siding, or decorative patterns that are contained within the Planned Development District ordinance. This essentially allows for the more 'farm house' style look and feel of the homes.

The Planning & Zoning Commission has unanimously recommended approval of this request. In addition, notices were sent to adjacent land/property owners within 500' of the property, and adjacent (2) HOAs (homeowners associations) were also notified. Staff has received back two notice from within the 500' buffer zone in favor of the applicant's request. Also, staff has received back one notice from within the 500' buffer zone in opposition of the applicant's proposed request.

The applicant then came forth to address Council.

Ryan Joyce 767 Justin Road Rockwall, TX 75087

Mr. Joyce introduced himself and shared that his company is a local company. He went on to share more extensive details with the Council concerning what he is proposing related to this residential development request. He expects the price point to start in the mid to upper \$500k's and go up from there.

Mayor Fowler opened the public hearing, asking if anyone would like to come forth and speak at this time.

Diana Devenney 2944 Pegasus Drive Garland TX (Property owner of 205 Dial Lane – Rockwall, TX)

Mrs. Devenney came forth and spoke about how this proposed development will affect her. She has owned this property since 1982. She is concerned about the price point of these homes being \$500k-\$550k +, and she does not consider that to be 'affordable housing' for Rockwall. She also spoke about

CPED – Crime Prevention by Development Design. Other cities such as Arlington and Carrollton have implemented this type of program. She wonders if staff has met with Police and Fire Departments to discuss how they will service this area. She is concerned that there are no alleyways, and some of the houses will back right up to her property line, and there is no line of sight to protect the properties from crime. She pointed out that her and her son's property (on Dial Lane) work hard to monitor their AG property for potential crime. She pointed out that she and her son have cleaned up beer cans, and - at one point - a criminal literally burned her house down at 205 Dial Lane. She believes that 'beer parties' and 'drug deals' occur, and she is concerned about the police and fire departments monitoring crime in this area and ensuring that vandalism that constantly happens stops occurring. She has concerns about the cul-de-sac that will be near Williams/Washington Street area...she is concerned that vehicles will literally jump the curb at the end of her driveway / easement. She is also concerned about a major utility line that is right on her and Mr. Bricker's property line. She wonders how the homes will receive utility services, and she gave indication that she hopes it won't be provided by 'trespassing' on her property. She pointed out that Oncor workers previously cut the lock on her property and accessed the utility easement to set utility poles, and they did a lot of damage to her property, all without even contacting her to make her aware they were doing so. She pointed out that this proposed development will cause her a lot of emotional distress, and she has a lot of safetyrelated concerns (especially related to the drug deals and beer cans and needles, etc.).

Jason Lain 5033 Brookview Drive Dallas, TX

Mr. Lain shared that he is with OM Housing, and he represents Mrs. Devenney at 205 Dial Lane. He knows that the only easement is located on-site at the 205 Dial Lane, Rockwall, TX site (belonging to the previous speaker, Mrs. Devenney). He pointed out that this development will result in 'pockets' that will be unlit and will lead to kids or anyone else doing essentially 'sinister' / 'criminal' type things at the rear of some of these homes (on the easement related to 205 Dial Lane). He suggested that a roadway be installed that would be a city-built and maintained roadway that would allow access for the Police and Fire Departments to be able to see, access and more closely monitor any criminal related activities might otherwise occur at the rear of this development.

Bob Wacker 309 Featherstone Drive Rockwall, TX

Mr. Wacker came forth and shared that he lives in Stone Creek, and he has some suggestions. He spoke about various items that the HOA will be responsible for maintaining over time, and how those costs will end up being the financial responsibility of the homeowners. He urged the City to review the HOA bylaws for this community and try to ensure that the HOA is financially solvent and stable enough to be able to afford all that it will be 'taking on.'

City Attorney, Mr. Frank Garza shared that the city cannot, by law, review HOA bylaws or make review of those contingent on approval of a zoning request / case in any way. That would legally be considered "contract zoning," and that is strictly prohibited by law.

There being no one else wishing to come forth and speak, Mayor Fowler then closed the Public Hearing.

Mayor Fowler asked if the developer will be notifying home buyers in this neighborhood that, at some point in the future, a major state-owned thoroughfare might run right by this development (SH-66 expansion). Mr. Joyce shared that he has no issue at all including disclosure information of some sort regarding the future plans for the SH-66 roadway improvements. Mr. Joyce shared information about setbacks, and he shared that sidewalks and landscaping will be installed. Those items will provide some level of 'buffering' related to any future SH-66 expansion/improvements that may occur. In addition, Mr. Ryan Miller, shared that a notation can be made on the face of the final plat, which is a document that is supposed to be provided to all residents at 'closing.' Mr. Joyce stated that the HOA will obtain and maintain insurance to help provide some level of protection to HOA maintained areas. He stated that, related to concerns expressed by the speakers during the Public Hearing, there is no better way to prevent crime than to have other people living adjacent to that property and having more eyes on the AG property that exists just adjacent to this proposed residential development.

Police Chief Ed Fowler shared comments related to 'crime pockets,' and he offered to meet with Mrs. Devenney to discuss the concerns she has related to crime and to try and address those concerns. Indication was given by staff that Planning and Police Department staff work together on CPTED "Crime Prevention Through Environmental Design" initiatives on any/all new development being proposed within the City of Rockwall. Mr. Miller shared that at least three police staff work with the Planning Department on 'plan review' for all new residential developments. In addition, Fire Chief Kenneth Cullins shared that the Fire Department is always involved in the plan review process as well.

Mayor Pro Tem Johannesen moved to approve Z2022-037. Councilmember Daniels seconded the motion. The ordinance caption was read as follows:

## CITY OF ROCKWALL ORDINANCE NO. <u>22-XX</u>

AN ORDINANCE OF THE CITY COUNCIL OF THE CITY OF ROCKWALL. TEXAS, AMENDING THE UNIFIED DEVELOPMENT CODE [ORDINANCE NO. 20-02] OF THE CITY OF ROCKWALL, AS HERETOFORE AMENDED, SO AS TO CHANGE THE ZONING FROM AN AGRICULTURAL (AG) DISTRICT, TWO-FAMILY (2F) DISTRICT, AND LIGHT INDUSTRIAL (LI) DISTRICT TO PLANNED DEVELOPMENT DISTRICT XX (PD-XX) FOR SINGLE-FAMILY 8.4 (SF-8.4) DISTRICT LAND USES ON THE SUBJECT PROPERTY, BEING A 65.309-ACRE TRACT OF LAND IDENTIFIED AS THE OAK CREEK SUBDIVISION; TRACT 6 OF THE G. W. REDLIN SURVEY, ABSTRACT NO. 183; AND PORTIONS OF TRACTS 1 & 6-1 OF THE G. W. REDLINE SURVEY, ABSTRACT NO. 183, CITY OF ROCKWALL, ROCKWALL COUNTY, TEXAS AND MORE FULLY DESCRIBED HEREIN BY EXHIBIT 'A' AND DEPICTED HEREIN BY EXHIBIT 'B'; PROVIDING FOR SPECIAL CONDITIONS; PROVIDING FOR A PENALTY OF FINE NOT TO EXCEED THE SUM OF TWO THOUSAND DOLLARS (\$2,000.00) FOR EACH OFFENSE; PROVIDING FOR A SEVERABILITY CLAUSE; PROVIDING FOR A REPEALER CLAUSE; PROVIDING FOR AN EFFECTIVE DATE.

The motion to approve passed by a vote of 7 ayes to 0 nays.

4. Z2022-038 - Hold a public hearing to discuss and consider a request by Ryan Joyce on Michael Joyce Properties on behalf of Mike Peoples for the approval of an ordinance for a <u>Zoning Change</u> amending Planned Development District 93 (PD-93) [Ordinance No. 22-22] to incorporate a 21.83-acre tract of land into the existing 93.97-acre tract of land being identified as Tract 4-01 of the M. B. Jones Survey, Abstract No. 122 and Tracts 13 & 25 and a portion of Tracts 10-02, 10-03, 25-1 & 26 of the W. M. Dalton Survey, Abstract No. 72, City of Rockwall, Rockwall County, Texas, zoned Agricultural (AG) District and Planned Development District 93 (PD-93) for Single-Family 10 (DF-10)

District land uses, situated within the SH-66 Overlay (SH-66 OV) District, located south of the intersection of Cornelius Road and FM-1141, and take any action necessary (1st Reading).

Planning Director, Ryan Miller, provided background information related to this agenda item. The applicant is requesting to amend the existing PD. Specifically, the applicant is proposing to incorporate an additional 21.83-acres of land and entitle it to add an additional 82 single-family residential lots to Planned Development District 93 (PD-93). The subject property is generally located between SH-66 and FM-1141 at the southwest corner of the intersection of FM-1141 and Cornelius Road. These lots will consist of three (3) lot types that were already established by Planned Development District 93 (PD-93): [1] 40 Type 'C' lots that are a minimum of 72' x 115' (or 9,000 SF), [2] 12 Type 'D' lots that are a minimum of 72' x 110' (or 8,400 SF), and [3] 30 Type 'E' lots that are a minimum of 62' x 110' (or 7,200 SF). This adjusts the gross density of Planned Development District 93 (PD-93) dwelling units per acre to 2.27 dwelling units per gross acre (i.e. 263 lots/115.80-acres = 2.2712 dwelling units per gross acre) for the total development. The proposed concept plan shows that the development will consist of a total of 29.72-acres of floodplain and 13.23-acres of open space maintained by the Homeowner's Association (HOA).

The City's Planning & Zoning Commission has reviewed this request and has made a recommendation to approve it. In addition, on July 22, 2022, staff mailed 64 notices to property owners and occupants within 500-feet of the subject property. Staff also notified the Caruth Lakes (Caruth Ridge Estates) Homeowner's Association (HOA), which is the only HOA within 1,500-feet of the subject property participating in the Neighborhood Notification Program. Staff has received two notices back in favor of this request being approved (and no opposition notices).

The applicant, Mr. Ryan Joyce with Michael Joyce Properties came forth again to speak regarding this particular agenda item. Following Mr. Joyce comments, Mayor Fowler opened the public hearing, asking if anyone would like to come forth and speak. There being no one indicating such, he then closed the Public Hearing.

Councilmember Jorif moved to approve Z2022-038. Councilmember Campbell seconded the motion. Councilmember Macalik expressed concern about the smaller lots being included as part of this proposed development. She does not believe that the smaller lots really fit in well with other, larger existing residential lots in and around this general area. Although she does have these concerns, she did express that she is very impressed with what Mr. Joyce is proposing.

Mr. Cain owns the property adjacent to this, and he does plan to develop it in the future; however, not until his grandson is finished riding dirt bikes on the property.

The ordinance was read as follows:

## CITY OF ROCKWALL ORDINANCE NO. <u>22-XX</u>

AN ORDINANCE OF THE CITY COUNCIL OF THE CITY OF ROCKWALL, TEXAS, AMENDING THE UNIFIED DEVELOPMENT CODE [ORDINANCE NO. 20-02] OF THE CITY OF ROCKWALL, AS HERETOFORE AMENDED, SO AS TO AMEND PLANNED DEVELOPMENT DISTRICT 93 (PD-93) [ORDINANCE NO. 22-22], BEING A 115.80-ACRE TRACT OF LAND IDENTIFIED AS TRACT 4-01 OF THE M. B. JONES SURVEY, ABSTRACT NO. 122, AND TRACTS 13 & 25 AND A PORTION OF TRACTS 10-02, 10-03, 25-1, & 26 OF THE W. M. DALTON SURVEY, ABSTRACT NO. 72 CITY OF ROCKWALL, ROCKWALL COUNTY, TEXAS AND MORE FULLY DESCRIBED HEREIN BY *EXHIBIT* 'A' AND DEPICTED HEREIN BY *EXHIBIT* 'B'; PROVIDING FOR SPECIAL CONDITIONS; PROVIDING FOR A PENALTY OF FINE NOT TO EXCEED THE SUM OF TWO THOUSAND DOLLARS (\$2,000.00) FOR EACH OFFENSE; PROVIDING FOR A SEVERABILITY CLAUSE; PROVIDING FOR A REPEALER CLAUSE; PROVIDING FOR AN EFFECTIVE DATE.

The motion to approve then passed by a vote of 6 ayes with 1 against (Macalik).

## **XII.** ACTION ITEMS

1. Discuss and consider (re)appointments to non-regulatory city boards and commissions, and take any action necessary.

Mayor Fowler indicated that the city council will be going back into Ex. Session to discuss some other appointments. So he would like to delay action on this particular item in order to take all appoint-related actions afterwards.

Mayor Pro Tem Johannesen moved to reappoint to the city's Planning & Zoning Commission John Womble, Brian Llewellyn, and Sedric Thomas (each for an additional two-year term thru August of 2024). He'd also like to newly appoint Ross Hustings to serve in the seat vacated by Eric Chodun (for a partial term thru August of 2023). Councilmember Macalik seconded the motion, which passed by a vote of 7 ayes to 0 nays.

Councilmember Campbell moved to reappoint Gary Freedman to the Animal Advisory Board (an additional, two-year term thru Aug. 2024). Fowler seconded the motion, which passed unanimously of those present.

Regarding the Airport Advisory Board, Councilmember Jorif made a motion to newly appoint Kyle Thompson and Kerry Shepherd to the two vacant seats left by Brad Bassett and Matt Murphey, who have both 'termed out' (terms will run thru Aug. of 2024). Macalik seconded motion, which passed unanimously of Council (7-0).

2. Discuss and consider granting permission for an alcohol waiver associated with the city's October 1, 2022, 14<sup>th</sup> Annual Rib Rub Run and Roll at Harry Myers Park in accordance with Chapter 30, Article I, Sec. 30-2, 'Regulated Activities in Parks' of the Code of Ordinances, and take any action necessary.

Parks Director, Travis Sales, came forth and briefed Council on this agenda item.

Mayor Pro Tem Johannesen moved to approve the alcohol waiver request for Harry Myers Park and to approve the downtown roadway closures as part of this event. Mayor Fowler seconded the motion, which passed by a vote of 5 ayes to 2 nays (Jorif and Daniels).

Mayor Fowler then recessed the public meeting to go back into Ex. Session at 7:19 p.m.

## XIII. EXECUTIVE SESSION.

THE CITY OF ROCKWALL CITY COUNCIL WILL RECESS INTO EXECUTIVE SESSION TO DISCUSS THE FOLLOWING MATTER AS AUTHORIZED BY CHAPTER 551 OF THE TEXAS GOVERNMENT CODE:

1. Discussion regarding City Manager employee evaluation, pursuant to Section 551.074 (Personnel Matters)

- 2. Discussion regarding appointment assignments for city council subcommittees and board liaisons, pursuant to Section, §551.074 (Personnel Matters)
- **3.** Discussion regarding (re)appointments to city regulatory boards and commissions, including conducting applicant interviews, pursuant to Section, §551.074 (Personnel Matters)
- XIV. RECONVENE PUBLIC MEETING & TAKE ANY ACTION AS RESULT OF EXECUTIVE SESSION

Fowler reconvened the public meeting at 8:17 p.m. See "Action Item 1" above.

**XV.** ADJOURNMENT

Mayor Fowler adjourned the meeting at 8:20 p.m.

PASSED AND APPROVED BY THE CITY COUNCIL OF THE CITY OF ROCKWALL, TEXAS ON THIS <u>6<sup>th</sup></u> DAY OF <u>SEPTEMBER</u>, 2022.

**KEVIN FOWLER, MAYOR** 

ATTEST:

**KRISTY TEAGUE, CITY SECRETARY** 



## ROCKWALL CITY COUNCIL SPECIAL MEETING Thursday, August 25, 2022 - 4:00 PM City Hall Council Chambers - 385 Goliad St., Rockwall, TX 75087

I. CALL PUBLIC MEETING TO ORDER (4:00 P.M.)

Mayor Fowler called the meeting to order at 4:02 p.m. Present were Mayor Kevin Fowler, Mayor Pro Tem Trace Johannesen and Councilmembers Clarence Jorif, Dana Macalik, Bennie Daniels and Mark Moeller. Also present were City Manager Mary Smith, Assistant City Manager Joey Boyd, as well as individual departmental directors and other staff. Councilmember Anna Campbell joined the meeting at 4:10 p.m. as noted below.

II. INVOCATION AND PLEDGE OF ALLEGIANCE - COUNCILMEMBER CAMPBELL

Councilmember Campbell was not yet present, so Mayor Fowler delivered the invocation and led the Pledge of Allegiance.

III. OPEN FORUM

Frank Tyminski 643 Windy Ridge Lane Rockwall, TX

Mr. Tyminski came forth and provided brief expressions of gratitude to some city staff members with whom he recently interacted. He went on to express brief comments pertaining to the proposed tax rate and budget.

Bob Wacker 309 Featherstone Rockwall, TX 75087

Mr. Wacker came forth and provided a lengthy presentation to Council related to the city's financial policies, historical information related to the tax rate(s), tax dollars collected over the years, the budget over time, etc. He generally expressed that he actually wishes that the city would raise the tax rate, rather than lower it.

It was noted that Councilmember Campbell arrived at 4:10 p.m. (during Mr. Wacker's comments).

No one else came forth to speak, so Mayor Fowler closed Open Forum.

## IV. WORK SESSION

 Hold a work session to discuss the City of Rockwall proposed budget for fiscal year 2023 (Note: a Public Hearing to hear public input re: the FY23 budget will appear on the Tues., Sept. 6, 2022 City Council Mtg. agenda)

Mayor Fowler provided brief, introductory comments related to the tax rate, sharing that this proposed budget aims to lower the effective tax rate. He commented about how the City Manager has been very conservatively projecting sales tax revenues for many years now, and she's done a good job over the years ensuring that the city has health 'reserves' in place. He generally indicated that he will allow City Manager Mary Smith to brief Council on the proposed budget at this time, and thereafter they will go section-by-section through the budget proposal. City Manager Mary Smith shared that her main focus for this upcoming fiscal year budget proposal is to ensure that staff salaries are adjusted so that the city can try and retain the employees it currently has while also remaining competitive in the market place. She indicated that other, neighboring cities in the area are all either proposing healthy raises or have already instituted those. So she feels strongly like this is an important focus for this upcoming budget year. She especially wants to ensure retention in public safety and also specifically in the Dispatch (911) center. She commented that the city dispatch center is fully staffed, and the current slate of employees we have in place work well together. She went on to provide a lengthy explanation regarding the "no new tax rate," under which a city must stay in order to avoid having to take the tax rate before the public for voter approval and chancing a tax rate rollback.

General discussion ensued between staff members and members of Council pertaining to the various departmental budget proposals and proposals for other, miscellaneous funds (i.e. the city's 'Recreational Development Fund;' "Airport Special Revenue Fund;" "(Police) Seized Funds).

Mayor Fowler suggested having Mrs. Smith round the proposed tax rate down to 29.25 cents (per \$100 dollars of assessed value). Mrs. Smith indicated that she can do so, as that will only cause her to have to adjust downward by about \$3,000.

V. ADJOURNMENT

Mayor Fowler adjourned the work session at 5:47 p.m.

PASSED AND APPROVED BY THE CITY COUNCIL OF THE CITY OF ROCKWALL, TEXAS ON THIS <u>6<sup>th</sup></u> DAY OF <u>SEPTEMBER</u>, <u>2022</u>.

**KEVIN FOWLER, MAYOR** 

ATTEST:

**KRISTY TEAGUE, CITY SECRETARY** 

## CITY OF ROCKWALL

## ORDINANCE NO. 22-45

## SPECIFIC USE PERMIT NO. S-286

AN ORDINANCE OF THE CITY COUNCIL OF THE CITY OF UNIFIED ROCKWALL, TEXAS, AMENDING THE DEVELOPMENT CODE (UDC) [ORDINANCE NO. 20-02] OF THE CITY OF ROCKWALL, ROCKWALL COUNTY, TEXAS, AS PREVIOUSLY AMENDED, SO AS TO GRANT A SPECIFIC USE PERMIT (SUP) TO ALLOW AN AGRICULTURAL ACCESSORY **BUILDING ON A TEN (10) ACRE PARCEL OF LAND, IDENTIFIED** AS LOT 2, BLOCK A, BREEZY HILL ADDITION, CITY OF ROCKWALL, ROCKWALL COUNTY, TEXAS; AND MORE SPECIFICALLY DEPICTED AND DESCRIBED AND DEPICTED IN EXHIBIT 'A' OF THIS ORDINANCE; PROVIDING FOR SPECIAL CONDITIONS; PROVIDING FOR A PENALTY OF FINE NOT TO EXCEED THE SUM OF TWO THOUSAND DOLLARS (\$2,000.00) FOR EACH OFFENSE; PROVIDING FOR A SEVERABILITY CLAUSE; PROVIDING FOR A REPEALER CLAUSE; PROVIDING FOR AN EFFECTIVE DATE.

**WHEREAS**, the City has received a request from David Scott and Christine Fischer for the approval of a <u>Specific Use Permit (SUP)</u> for an Agricultural Accessory Building on a ten (10) acre parcel of land identified as Lot 2, Block A, Breezy Hill Lane Addition, City of Rockwall, Rockwall County, Texas, zoned Agricultural (AG) District, generally located at the terminus of Breezy Hill Lane, and being more specifically described and depicted in *Exhibit* 'A' of this ordinance, which herein after shall be referred to as the *Subject Property* and incorporated by reference herein; and

**WHEREAS**, the Planning and Zoning Commission of the City of Rockwall and the governing body of the City of Rockwall, in compliance with the laws of the State of Texas and the ordinances of the City of Rockwall, have given the requisite notices by publication and otherwise, and have held public hearings and afforded a full and fair hearing to all property owners generally, and to all persons interested in and situated in the affected area and in the vicinity thereof, the governing body in the exercise of its legislative discretion has concluded that the Unified Development Code (UDC) [*Ordinance No. 20-02*] of the City of Rockwall should be amended as follows:

NOW, THEREFORE, BE IT ORDAINED by the City Council of the City of Rockwall, Texas;

**SECTION 1.** That the Unified Development Code (UDC) [*Ordinance No. 20-02*] of the City of Rockwall, as heretofore amended, be and the same is hereby amended so as to grant a Specific Use Permit (SUP) allowing an *Agricultural Accessory Building* as stipulated by Subsection 01.01, *Use of Land and Buildings*, of Article 04, *Permissible Uses*, of the Unified Development Code (UDC) [*Ordinance No. 20-02*] on the *Subject Property*; and,

**SECTION 2.** That the Specific Use Permit (SUP) shall be subject to the requirements set forth in Subsection 01.01, *Use of Land and Buildings*, of Article 04, *Permissible Uses*, of the Unified Development Code (UDC) [Ordinance No. 20-02]-- as heretofore amended and as may be amended in the future --, and with the following conditions:

## 2.1. OPERATIONAL CONDITIONS

The following conditions pertain to the operation of an *Agricultural Accessory Building* on the *Subject Property* and conformance to these conditions are required for continued operations:

- (1) The *Agricultural Accessory Building* shall generally conform to the concept plan and the conceptual building elevations depicted in *Exhibit 'B & 'C'* of this ordinance.
- (2) The Agricultural Accessory Building shall not exceed a maximum size of 4,999 SF.
- (3) The *Agricultural Accessory Building* shall not exceed a maximum height of 15-feet as measured to the mid-point of the pitched roof.
- (4) The Agricultural Accessory Building shall have a minimum of 3:12 roof pitch.

## 2.2. COMPLIANCE

Approval of this ordinance in accordance with Subsection 02.02, *Specific Use Permits (SUP)*, of Article 11, *Development Applications and Review Procedures*, of the Unified Development Code (UDC) will require compliance to the following:

(1) Upon obtaining a Building Permit, should the homeowner fail to meet the minimum operational requirements set forth herein and outline in the Unified Development Code (UDC), the City Council may (after proper notice) initiate proceedings to revoke the Specific Use Permit (SUP) in accordance with Section 2.02(F), Revocation, of Article 11, Development Applications and Review Procedures, of the Unified Development Code (UDC).

**SECTION 3.** That the official zoning map of the City be corrected to reflect the changes in zoning described herein.

**SECTION 4.** That all ordinances of the City of Rockwall in conflict with the provisions of this ordinance be, and the same are hereby repealed to the extent of that conflict.

**SECTION 5.** Any person, firm, or corporation violating any of the provisions of this ordinance shall be deemed guilty of a misdemeanor and upon conviction shall be punished by a penalty of fine not to exceed the sum of *TWO THOUSAND DOLLARS (\$2,000.00)* for each offence and each and every day such offense shall continue shall be deemed to constitute a separate offense.

**SECTION 6.** If any section or provision of this ordinance or the application of that section or provision to any person, firm, corporation, situation or circumstance is for any reason judged invalid, the adjudication shall not affect any other section or provision of this ordinance or the application of any other section or provision to any other person, firm, corporation, situation or circumstance, and the City Council declares that it would have adopted the valid portions and applications of the ordinance without the invalid parts and to this end the provisions of this ordinance shall remain in full force and effect.

**SECTION 7.** That this ordinance shall take effect immediately from and after its passage.

# PASSED AND APPROVED BY THE CITY COUNCIL OF THE CITY OF ROCKWALL, TEXAS, THIS THE $6^{th}$ DAY OF SEPTEMBER, 2022.

ATTEST:

Kevin Fowler, Mayor

Kristy Teague, City Secretary

## **APPROVED AS TO FORM:**

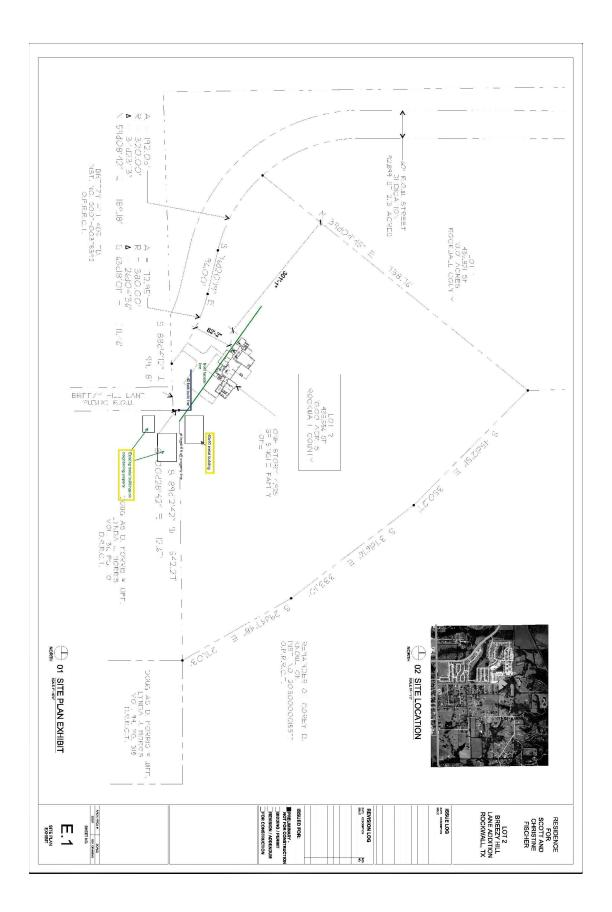
Frank J. Garza, City Attorney

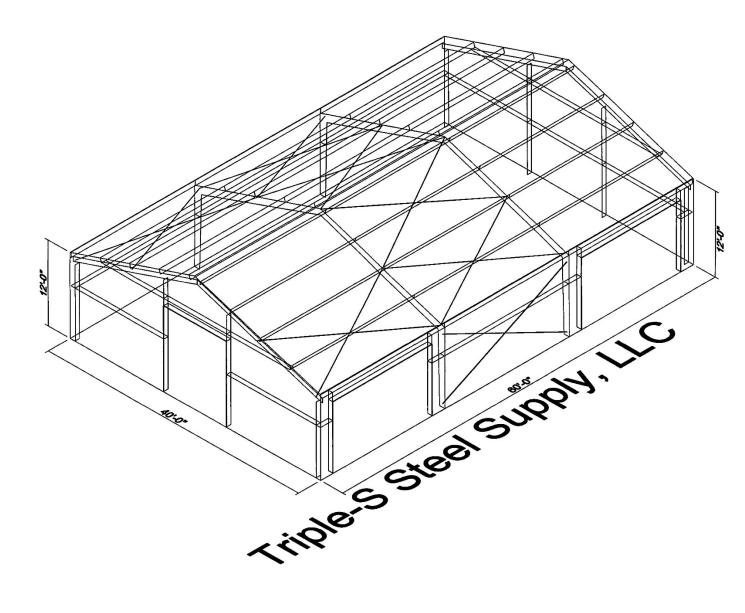
1<sup>st</sup> Reading: <u>August 15, 2022</u>

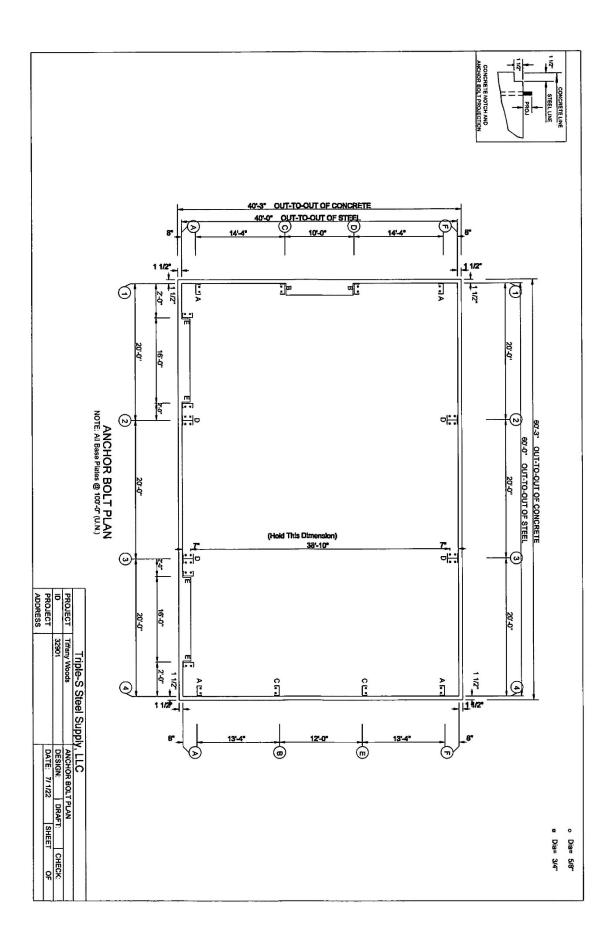
2<sup>nd</sup> Reading: <u>September 6, 2022</u>

<u>Address:</u> 1101 Breezy Hill Lane <u>Legal Description:</u> Lot 2, Block A, Breezy Hill Lane Addition









## **CITY OF ROCKWALL**

## ORDINANCE NO. 22-46

AN ORDINANCE OF THE CITY COUNCIL OF THE CITY OF ROCKWALL, TEXAS, AMENDING THE UNIFIED DEVELOPMENT CODE [ORDINANCE NO. 20-02] OF THE CITY OF ROCKWALL, AS HERETOFORE AMENDED, SO AS TO CHANGE THE ZONING FROM AN AGRICULTURAL (AG) DISTRICT, TWO-FAMILY (2F) DISTRICT, AND LIGHT INDUSTRIAL (LI) DISTRICT то PLANNED DEVELOPMENT DISTRICT 97 (PD-97) FOR SINGLE-FAMILY 8.4 (SF-8.4) DISTRICT LAND USES ON THE SUBJECT PROPERTY, BEING A 65.309-ACRE TRACT OF LAND IDENTIFIED AS THE OAK CREEK SUBDIVISION; TRACT 6 OF THE G. W. REDLIN SURVEY, ABSTRACT NO. 183; AND PORTIONS OF TRACTS 1 & 6-1 OF THE G. W. REDLINE SURVEY, ABSTRACT NO. 183, CITY OF ROCKWALL, ROCKWALL COUNTY, TEXAS AND MORE FULLY DESCRIBED HEREIN BY EXHIBIT 'A' AND DEPICTED HEREIN BY EXHIBIT 'B': PROVIDING FOR SPECIAL CONDITIONS: PROVIDING FOR A PENALTY OF FINE NOT TO EXCEED THE SUM OF TWO THOUSAND DOLLARS (\$2,000.00) FOR EACH OFFENSE; PROVIDING FOR A SEVERABILITY CLAUSE; PROVIDING FOR A REPEALER CLAUSE; **PROVIDING FOR AN EFFECTIVE DATE.** 

**WHEREAS**, the City has received a request by Ryan Joyce of the Michael Joyce Properties on behalf of Bill Bricker of Columbia Development Company for the approval of a zoning change from an Agricultural (AG) District, Two-Family (2F) District, and Light Industrial (LI) District to a Planned Development District for Single-Family 8.4 (SF-8.4) District land uses, on a 65.309-acre tract of land identified as the Oak Creek Subdivision and Tract 6 and portions of Tracts 1 & 6-1 of the G. W. Redlin Survey, Abstract No. 183, City of Rockwall, Rockwall County, Texas, zoned Agricultural (AG) District, Two-Family (2F) District, and Light Industrial (LI) District, situated within the SH-205 By-Pass Overlay (SH-205 BY OV) District, generally bounded by John King Boulevard, E. Williams Street, E. Washington Street, and Harry Myers Park, and more fully described in *Exhibit 'A'* and depicted in *Exhibit 'B'* of this ordinance, which hereinafter shall be referred to as the *Subject Property* and incorporated by reference herein; and

**WHEREAS**, the Planning and Zoning Commission of the City of Rockwall and the governing body of the City of Rockwall in compliance with the laws of the State of Texas and the ordinances of the City of Rockwall have given the requisite notices by publication and otherwise, and have held public hearings and afforded a full and fair hearing to all property owners generally and to all persons interested in and situated in the affected area, and in the vicinity thereof, and the governing body in the exercise of its legislative discretion, has concluded that the Unified Development Code [*Ordinance No. 20-02*] should be amended as follows:

# NOW, THEREFORE, BE IT ORDAINED BY THE CITY COUNCIL OF THE CITY OF ROCKWALL, TEXAS:

**SECTION 1.** That the *Subject Property* shall be used only in the manner and for the purposes authorized by this Planned Development District Ordinance and the Unified Development Code [*Ordinance No. 20-02*] of the City of Rockwall as heretofore amended, as amended herein by granting this zoning change, and as maybe amended in the future;

**SECTION 2.** That development of the *Subject Property* shall generally be in accordance with

the *Concept Plan*, depicted in *Exhibit 'C'* of this ordinance, attached hereto and incorporated herein by reference as *Exhibit 'C'*, which is deemed hereby to be a condition of approval of the amended zoning classification for the *Subject Property*;

**SECTION 3.** That development of the *Subject Property* shall generally be in accordance with the *Density and Development Standards*, outlined in *Exhibit 'D'* of this ordinance, attached hereto and incorporated herein by reference as *Exhibit 'D'*, which is deemed hereby to be a condition of approval of the amended zoning classification for the *Subject Property*;

**SECTION 4.** That a *Master Parks and Open Space Plan* for the *Subject Property*, prepared in accordance with this ordinance and consistent with the *Planned Development Concept Plan* described in *Exhibit 'C'* of this ordinance, shall be considered for approval by the City Council following recommendation of the Parks and Recreation Board.

**SECTION 5.** That development of the *Subject Property* shall be in conformance with the schedule listed below (*except as set forth below with regard to simultaneous processing and approvals*).

- (a) The procedures set forth in the City's subdivision regulations on the date this ordinance is approved by the City, as amended by this ordinance [*including Subsections 5(b) through 5(g) below*], shall be the exclusive procedures applicable to the subdivision and platting of the *Subject Property*.
- (b) The following plans and plats shall be required in the order listed below (except as set forth below with regard to simultaneous processing and approvals). The City Council shall act on an application for a Master Parks and Open Space Plan in accordance with the time period specified in Section 212.009 of the Texas Local Government Code.
  - (1) Master Parks and Open Space Plan
     (2) Master Plat
     (3) Preliminary Plat
     (4) PD Site Plan
     (5) Final Plat
- (c) <u>Master Parks and Open Space Plan</u>. A Master Parks and Open Space Plan for the Subject Property, as depicted in Exhibit 'C' of this ordinance, prepared in accordance with this ordinance, shall be considered for approval by the City Council following recommendation of the Parks and Recreation Board.
- (d) <u>Master Plat</u>. A Master Plat for the Subject Property, as depicted in Exhibit 'C' of this ordinance, shall be submitted and shall identify the proposed timing of each phase of the proposed development. A Master Plat application may be processed by the City concurrently with a Master Parks and Open Space Plan application for the development.
- (e) <u>Preliminary Plat</u>. A Preliminary Plat for each phase of the Subject Property, as depicted in Exhibit 'C' of this ordinance, shall be submitted in accordance with the phasing plan established by the Master Plat and shall include a Treescape Plan for the phase being Preliminary Platted. A Preliminary Plat application may be processed by the City concurrently with a Master Plat and a Master Parks and Open Space Plan application for the development.

- (f) <u>PD Site Plan</u>. A PD Site Plan for each phase of the development of the Subject Property, as depicted in Exhibit 'C' of this ordinance, shall be submitted and shall identify all site/landscape/hardscape plan(s) for all open space, neighborhood parks, trail systems, street buffers and entry features. A PD Site Plan application may be processed by the City concurrently with a Final Plat application for the development.
- (g) *Final Plat.* Prior to the issuance of any building permits, a *Final Plat*, conforming to the *Preliminary Plat*, shall be submitted for approval.

**SECTION 6.** That any person, firm, or corporation violating any of the provisions of this ordinance shall be deemed guilty of a misdemeanor and upon conviction shall be punished by a penalty of fine not to exceed the sum of *Two Thousand Dollars* (\$2,000.00) for each offense and each and every day such offense shall continue shall be deemed to constitute a separate offense;

**SECTION 7.** That if any section, paragraph, or provision of this ordinance or the application of that section, paragraph, or provision to any person, firm, corporation or situation is for any reason judged invalid, the adjudication shall not affect any other section, paragraph, or provision of this ordinance or the application of any other section, paragraph or provision to any other person, firm, corporation or situation, nor shall adjudication affect any other section, paragraph, or provision of the Unified Development Code, and the City Council declares that it would have adopted the valid portions and applications of the ordinance without the invalid parts and to this end the provisions for this ordinance are declared to be severable;

**SECTION 8.** The standards in this ordinance shall control in the event of a conflict between this ordinance and any provision of the Unified Development Code or any provision of the City Code, ordinance, resolution, rule, regulation, or procedure that provides a specific standard that is different from and inconsistent with this ordinance. References to zoning district regulations or other standards in the Unified Development Code (including references to the *Unified Development Code*), and references to overlay districts, in this ordinance or any of the Exhibits hereto are those in effect on the date this ordinance was passed and approved by the City Council of the City of Rockwall, Texas;

SECTION 9. That this ordinance shall take effect immediately from and after its passage;

# PASSED AND APPROVED BY THE CITY COUNCIL OF THE CITY OF ROCKWALL, TEXAS, THIS THE $6^{TH}$ DAY OF SEPTEMBER, 2022.

ATTEST:

Kevin Fowler, Mayor

Kristy Teague, City Secretary

APPROVED AS TO FORM:

Frank J. Garza, City Attorney

1<sup>st</sup> Reading: <u>August 15, 2022</u>

2<sup>nd</sup> Reading: <u>September 6, 2022</u>

BEING a tract of land situated in the GEORGE W. REDLIN SURVEY, ABSTRACT NO. 183, City of Rockwall, Rockwall County, Texas and being all of OAK CREEK, an Addition to the City of Rockwall, Rockwall County, Texas according to the Plat thereof recorded in Cabinet B, Slide 201, Plat Records, Rockwall County, Texas and being part of those tracts of land described in Deed to Rockwall Property Corporation, as recorded in Volume 444, Page 146 and Volume 2002, Page 150, Deed Records, Rockwall County, Texas and being all of that tract of land described in Deed to Rockwall Property Corporation, as recorded in Volume 2051, Page 53, Deed Records, Rockwall County, Texas and being more particularly described as follows:

BEGINNING at a ½-inch iron rod found in the south line of State Highway No. 66, a 60-foot right-of-way, for the common northwest corner of said OAK CREEK Addition and said Rockwall Property Corporation tract recorded in Volume 2051, Page 53 and northeast corner of that tract of land described in Deed to Rockwall Independent School District, as recorded in Volume 105, Page 153, Deed Records, Rockwall County, Texas;

THENCE North 88 degrees 29 minutes 03 seconds East, with said south line, a distance of 411.45-feet to a wood post found for the common northeast corner of said OAK CREEK Addition and said Rockwall Property Corporation tract recorded in Volume 2051, Page 53 and northwest corner of said Rockwall Property Corporation tract recorded in Volume 2002, Page 150;

THENCE South 00 degrees 56 minutes 16 seconds East, leaving said south line and with the common west line of said Rockwall Property Corporation tract recorded in Volume 2002, Page 150 and east line of said OAK CREEK Addition and said Rockwall Property Corporation tract recorded in Volume 2051, Page 53, a distance of 705.40-feet to a ½-inch iron rod with a yellow plastic cap stamped "JVC" set for corner;

THENCE North 59 degrees 30 minutes 28 seconds East, leaving said common line, a distance of 503.69-feet to a point for corner;

THENCE South 69 degrees 21 minutes 48 seconds East, a distance of 40.60-feet to a point for corner;

THENCE South 25 degrees 06 minutes 25 seconds East, a distance of 64.89-feet to a point for corner;

THENCE South 31 degrees 25 minutes 37 seconds East, a distance of 51.80-feet to a point for corner;

THENCE South 09 degrees 09 minutes 13 seconds East, a distance of 55.61-feet to a point for corner;

THENCE South 16 degrees 55 minutes 05 seconds East, a distance of 49.61-feet to a point for corner;

THENCE South 03 degrees 11 minutes 20 seconds East, a distance of 109.33-feet to a point for corner;

THENCE South 04 degrees 27 minutes 24 seconds East, a distance of 60.49-feet to a point for corner;

THENCE South 16 degrees 19 minutes 49 seconds West, a distance of 39.76-feet to a point for corner;

THENCE South 08 degrees 12 minutes 45 seconds East, a distance of 48.89-feet to a point for corner;

THENCE South 64 degrees 09 minutes 47 seconds East, a distance of 66.87-feet to a point for corner;

THENCE South 47 degrees 50 minutes 45 seconds East, a distance of 73.04-feet to a point for corner;

THENCE South 42 degrees 29 minutes 55 seconds East, a distance of 44.81-feet to a point for corner;

THENCE North 85 degrees 31 minutes 53 seconds East, a distance of 53.72-feet to a point for corner;

THENCE South 25 degrees 10 minutes 09 seconds East, a distance of 84.31-feet to a point for corner;

THENCE South 42 degrees 22 minutes 14 seconds East, a distance of 59.42-feet to a point for corner;

THENCE South 47 degrees 09 minutes 28 seconds East, a distance of 71.66-feet to a point for corner;

THENCE South 02 degrees 46 minutes 29 seconds West, a distance of 57.76-feet to a point for corner;

THENCE South 31 degrees 26 minutes 15 seconds East, a distance of 71.66-feet to a point for corner;

THENCE South 18 degrees 53 minutes 46 seconds East, a distance of 88.10-feet to a point for corner;

THENCE South 11 degrees 41 minutes 53 seconds East, a distance of 110.02-feet to a point for corner;

THENCE South 53 degrees 25 minutes 21 seconds West, a distance of 34.88-feet to a point for corner;

THENCE South 20 degrees 12 minutes 22 seconds East, a distance of 44.84-feet to a point for corner;

THENCE South 79 degrees 08 minutes 23 seconds East, a distance of 90.02-feet to a point for corner;

THENCE South 56 degrees 28 minutes 11 seconds East, a distance of 62.92-feet to a point for corner;

THENCE South 87 degrees 49 minutes 07 seconds East, a distance of 28.55-feet to a point for corner;

THENCE South 05 degrees 58 minutes 08 seconds West, a distance of 28.02-feet to a point for corner;

THENCE South 10 degrees 07 minutes 55 seconds East, a distance of 46.33-feet to a point for corner;

THENCE South 10 degrees 56 minutes 13 seconds East, a distance of 88.76-feet to a point for corner;

THENCE South 42 degrees 32 minutes 37 seconds East, a distance of 66.83-feet to a point for corner;

THENCE South 05 degrees 48 minutes 00 seconds West, a distance of 37.66-feet to a point for corner;

THENCE South 27 degrees 06 minutes 51 seconds East, a distance of 115.84-feet to a point for corner;

THENCE South 36 degrees 05 minutes 07 seconds East, a distance of 93.26-feet to a point for corner;

THENCE South 09 degrees 53 minutes 27 seconds East, a distance of 144.51-feet to a point for corner in the common south line of said Rockwall Property Corporation tract recorded in Volume 444, Page 146 and north line of that tract of land described in Deed to Robert O. Dillender and wife, Sherry Dillender, as recorded in Volume 3356, Page 177, Deed Records, Rockwall County, Texas;

THENCE Westerly, with said south line, the following four (4) courses and distances:

North 89 degrees 15 minutes 43 seconds West, a distance of 1,002.42-feet to a ½-inch iron rod with a yellow plastic cap stamped "JVC" set for the common northwest corner of that tract of land described in Deed to F&F Holdings I, Ltd., as recorded in Document No. 2020000031089, Deed Records, Rockwall County, Texas and northeast corner of that tract of land described in Deed to D. Richard Devenney and wife, Diana Devenney, as recorded in Volume 165, Page 116, Deed Records, Rockwall County, Texas;

North 87 degrees 11 minutes 23 seconds West, a distance of 295.74-feet to a ½-inch iron rod with a yellow plastic cap stamped "JVC" set for the common northwest corner of said D. Richard Devenney and wife, Diana Devenney tract and an interior ell corner of said Rockway Property Corporation tract recorded in Volume 444, Page 146;

South 01 degrees 26 minutes 13 seconds West, a distance of 426.00-feet to a ½-inch iron rod with a yellow plastic cap stamped "JVC" set for the common southwest corner of said D. Richard Devenney and wife, Diana Devenney tract and an exterior ell corner of said Rockway Property Corporation tract recorded in Volume 444, Page 146;

South 88 degrees 33 minutes 07 seconds West, a distance of 724.98-feet to a ½-inch iron rod with a red plastic cap stamped "SPARK SURVEY" found in the north line of Washington Street, a variable width right-of-way, for the common southwest corner of said Rockway Property Corporation tract recorded in Volume 444, Page 146 and southeast corner of that tract of land described in Deed to City of Rockwall, as recorded in Volume 2163, Page 96, Deed Records, Rockwall County, Texas;

THENCE Northerly, with the east line of said City of Rockwall tract, the following three (3) courses and distances:

North 24 degrees 23 minutes 30 seconds East, a distance of 884.48-feet to a ½-inch iron rod with a red plastic cap stamped "SPARK SURVEY" found at the beginning of a curve to the left having a central angle of 25 degrees 00 minutes 38 seconds, a radius of 700.00-feet and a chord bearing and distance of North 11 degrees 53 minutes 11 seconds East, 303.14-feet;

Northerly, with said curve to the left, an arc distance of 305.56-feet to a ½-inch iron rod with a red plastic cap stamped "SPARK SURVEY" found for corner;


North 00 degrees 37 minutes 07 seconds West, a distance of 201.44-feet to a ½-inch iron rod with a yellow plastic cap stamped "JVC" set for the common northeast corner of said City of Rockwall tract and an exterior ell corner of said Rockwall Property Corporation tract recorded in Volume 444, Page 146;

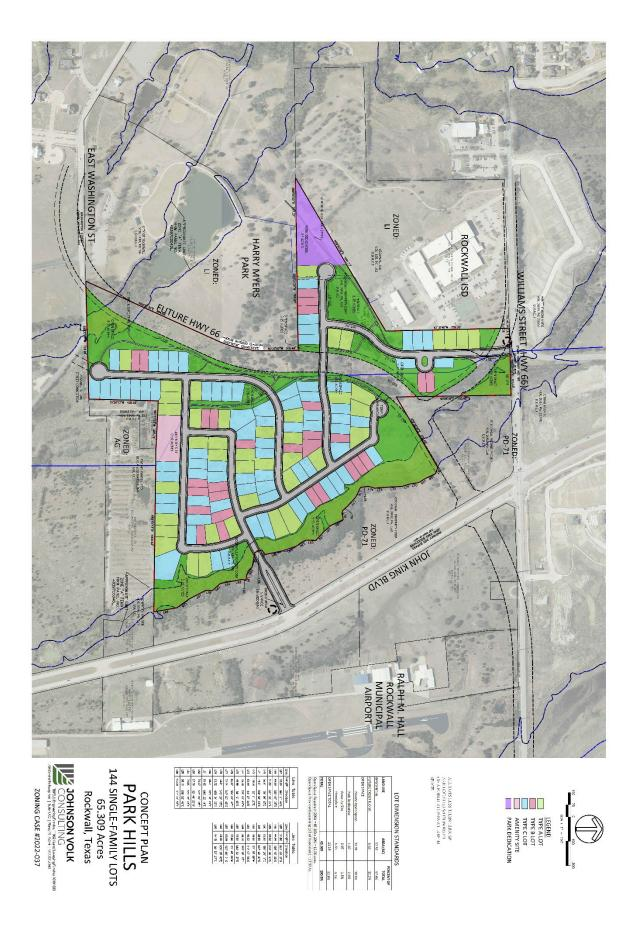
THENCE South 89 degrees 07 minutes 35 seconds West, a distance of 762.97-feet to a 3/8-inch iron rod found for the common northwest corner of said City of Rockwall tract and northeast corner of *MUNICIPAL PARK ADDITION*, an Addition to the City of Rockwall, Rockwall County, Texas according to the Plat thereof recorded in Cabinet B, Slide 49, Plat Records, Rockwall County, Texas;

THENCE South 89 degrees 15 minutes 52 seconds West, with the north line of said MUNICIPAL PARK ADDITION, a distance of 297.37-feet to a ½-inch iron rod with a yellow plastic cap stamped "JVC" set for the southwest corner of the above-mentioned OAK CREEK Addition;

THENCE North 59 degrees 30 minutes 28 seconds East, leaving said north line and with the west line of said OAK CREEK Addition, a distance of 1,091.77-feet to a <sup>1</sup>/<sub>2</sub>-inch iron rod found for corner;

THENCE North 01 degrees 18 minutes 48 seconds West, continuing with said west line, a distance of 759.30-feet to the POINT OF BEGINNING and containing 65.309 acres of land, more or less.





## DENSITY AND DEVELOPMENT STANDARDS.

- (1) <u>Permitted Uses</u>. Unless specifically provided by this Planned Development District ordinance, only those uses permitted within the Single-Family 8.4 (SF-8.4) District, as stipulated by the *Permissible Use Charts* contained in Article 04, *Permissible Uses*, of the Unified Development Code (UDC), are allowed on the *Subject Property*.
- (2) <u>Lot Composition and Layout</u>. The lot layout and composition shall generally conform to the Concept Plan depicted in Exhibit 'C' and stated in Table 1, which is as follows:

TABLE 1: LOT COMPOSITION

Lot Type	Minimum Lot Size (FT)	Minimum Lot Size (SF)	Dwelling Units (#)	Dwelling Units (%)
A	72' x 120'	8,400 SF	41	28.50%
В	62' x 120'	7,200 SF	75	52.10%
С	52' x 120'	6,000 SF	28	19.40%
	Ма	ximum Permitted Units:	144	100.00%

(3) <u>Density and Dimensional Requirements</u>. Unless specifically provided by this Planned Development District ordinance, the development standards stipulated by the Single-Family 8.4 (SF-8.4) District, as specified by Article 05, *District Development Standards*, of the Unified Development Code (UDC) are applicable to all development on the *Subject Property*. The maximum permissible density for the *Subject Property* shall not exceed <u>2.21</u> dwelling units per gross acre of land; however, in no case should the proposed development exceed <u>144</u> units. All lots shall conform to the standards depicted in *Table 2*, which are as follows:

#### TABLE 2: LOT DIMENSIONAL REQUIREMENTS

Lot Type (see Concept Plan) ►	Α	В	С
Minimum Lot Width <sup>(1)</sup>	72'	62'	52'
Minimum Lot Depth	120'	120'	120'
Minimum Lot Area	8,400 SF	7,200 SF	6,000 SF
Minimum Front Yard Setback <sup>(2), (5) &amp; (6)</sup>	20'	20'	20'
Minimum Side Yard Setback	6'	6'	6'
Minimum Side Yard Setback (Adjacent to a Street) <sup>(2), (5) &amp; (7)</sup>	15'	15'	15'
Minimum Length of Driveway Pavement	20'	20'	20'
Maximum Height <sup>(3)</sup>	35'	35'	35'
Minimum Rear Yard Setback <sup>(4)</sup>	10'	10'	10'
Minimum Area/Dwelling Unit (SF) [Air-Conditioned Space]	2,500 SF	2,500 SF	2,400 SF
Maximum Lot Coverage	65'	65'	65'

General Notes:

- <sup>1</sup>: Lots fronting onto curvilinear streets, cul-de-sacs and eyebrows may have the front lot width reduced by 20% as measured at the front property line provided that the lot width will be met at the *Front Yard Building Setback*. Additionally, the lot depth on lots fronting onto curvilinear streets, cul-de-sacs and eyebrows may be reduced by up to ten (10) percent, but shall meet the minimum lot size for each lot type referenced in *Table 1*.
- <sup>2</sup>: The location of the *Front Yard Building Setback* as measured from the front property line.
- <sup>3</sup>: The Maximum Height shall be measured to the eave or top plate (whichever is greater) of the single-family home.
- 4: The location of the Rear Yard Building Setback as measured from the rear property line.
- <sup>5</sup>: Sunrooms, porches, stoops, bay windows, balconies, masonry clad chimneys, eaves and similar architectural features may encroach beyond the *Front Yard Building Setback* and *Side Yard Building Setback* by up to five (5) feet for any property. A sunroom is an enclosed room no more than 15-feet in width that has glass on at least 50% of each of the encroaching faces.

<sup>6</sup>: *J-Swing* or *Traditional Swing Garages* are permitted to encroach into the front yard building setback a minimum of five (5) feet.

<sup>7</sup>: All Corner Lots that back to a lot that fronts onto the same street that the Corner Lot sides to (*i.e. a Keystone Lot*), shall have a setback that is equal to the front setback of the fronting lot. In addition, no solid fence shall be situated within this setback.

- (4) <u>Building Standards</u>. All development shall adhere to the following building standards:
  - (a) <u>Masonry Requirement</u>. The minimum masonry requirement for the exterior façade of all buildings shall be 90% (excluding dormers and walls over roof areas). For the purposes of this ordinance, the masonry requirement shall be limited to full width brick, natural stone, and cast stone. Cementitious fiberboard (e.g. HardiBoard or Hardy Plank) in a horizontal lap-siding, board-and-batten siding, or a decorative pattern (see examples below) may be used for up to 80% of the masonry requirement; however, administrative from the Director of Planning and Zoning approval may be requested for housing plans that utilize cementitous fiberboard in excess of 80% of the masonry requirement on a case-by-case basis.

FIGURE 1: EXAMPLES OF CEMENTITIOUS FIBERBOARD



FIGURE 2: EXAMPLES OF BOARD AND BATTEN



Continued on Next Page ....

FIGURE 3: EXAMPLES OF HORIZONTAL LAP



- (b) <u>*Roof Pitch.*</u> A minimum of an 8:12 roof pitch is required on all structures with the exception of dormers, sunrooms and porches, which shall have a minimum of a 4:12 roof pitch.
- (c) <u>Garage Orientation and Garage Doors</u>. All of the Type 'C' lots (*i.e. the 52' x 120' lots*) may be oriented toward the street in a *Front Entry* garage configuration; however, the front façade of the garage must be situated a minimum of five (5) feet behind the front façade of the primary structure. The remaining *Type 'A' & 'B'* lots (*i.e. the 62' x 120' and 72' x 120' lots*) shall be oriented in a *J-Swing* (or *Traditional Swing*) configuration or be situated a minimum of 20-feet behind the front façade of the home. In addition, all garage configurations shall have upgraded finishes that consist of the following architectural elements: [1] coach lighting, [2] carriage style hardware and lighting, [3] decorative wood doors or wood overlays on insulated metal doors, and [4] driveways that are constructed with ornamental stamped concrete brick pavers, stained finished, or salt finished [see Figures 4-6 for examples of upgraded or enhanced finishes].

FIGURE 4: EXAMPLES OF ENHANCED WOOD GARAGE DOOR



FIGURE 5: EXAMPLES OF UPGRADED FINISHES









**DIVIDED BAYS** 

CARRIAGE HARDWARE CEDAR CLADDING

ORNAMENTAL PAVING

FIGURE 6: EXAMPLES OF UPGRADED GARAGES



(5) <u>Anti-Monotony Restrictions</u>. The development shall adhere to the Anti-Monotony Matrix depicted in *Table 3* below (for spacing requirements see Figures 7 & 8 below).

## TABLE 3: ANTI-MONOTONY MATRIX

Minimum Lot Size	Elevation Features
8,400 SF	(1), (2), (3), (4)
7,200 SF	(1), (2), (3), (4)
6,000 SF	(1), (2), (3), (4)
	8,400 SF 7,200 SF

(a) Identical brick blends or paint colors may not occur on adjacent (*side-by-side*) properties along any block face without at least five (5) intervening homes of differing materials on

the same side of the street beginning with the adjacent property and six (6) intervening homes of differing materials on the opposite side of the street.

- (b) Front building elevations shall not repeat along any block face without at least five (5) intervening homes of differing appearance on the same side of the street and six (6) intervening homes of differing appearance on the opposite side of the street. The rear elevation of homes backing to open space, SH-66 (*Future*), or Harry Myers Park shall not repeat without at least five (5) intervening homes of differing appearance. Homes are considered to have a differing appearance if any of the following two (2) items deviate:
  - (1) Number of Stories
  - (2) Permitted Encroachment Type and Layout
  - (3) Roof Type and Layout
  - (4) Articulation of the Front Façade
- (c) Permitted encroachment (*i.e. porches and sunroom*) elevations shall not repeat or be the same along any block face without at least five (5) intervening homes of sufficient dissimilarity on the same side of the street beginning with the home adjacent to the subject property and six (6) intervening homes beginning with the home on the opposite side of the street.
- (d) Each phase of the subdivision will allow for a maximum of four (4) compatible roof colors, and all roof shingles shall be an architectural or dimensional shingle (*3-Tab Roofing Shingles are prohibited*).

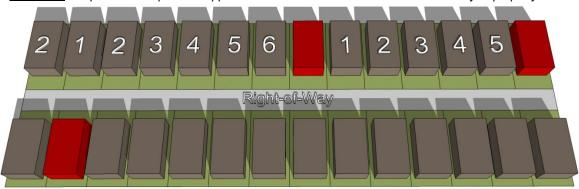
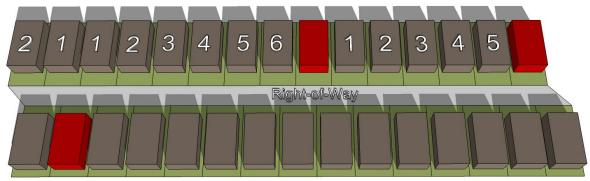


FIGURE 7: Properties line up on the opposite side of the street. Where RED is the subject property.

FIGURE 8: Properties do not line up on opposite side of the street. Where RED is the subject property.



- (6) <u>Fencing Standards</u>. All individual residential fencing and walls shall be architecturally compatible with the design, materials and colors of the primary structure on the same lot, and meet the following standards:
  - (a) *Front Yard Fences*. Front yard fences shall be prohibited.
  - (b) <u>Wood Fences</u>. All solid fencing shall be constructed utilizing standard cedar fencing materials (*spruce fencing is prohibited*) that are a minimum of ½-inch or greater in thickness. Fences shall be *board-on-board* panel fence that is constructed a minimum of six (6) feet in height and a maximum of eight (8) feet in height. Posts, fasteners, and bolts shall be formed from hot dipped galvanized or stainless steel. All cedar pickets shall be placed on the public side (*i.e. facing streets, alleys, open space, parks, and/or neighboring properties*). All posts and/or framing shall be placed on the private side (*i.e. facing towards the home*) of the fence. All wood fences shall be smooth finished, free of burs and splinters, and be stained and sealed on both sides of the fence. Painting a fence with oil or latex based paint shall be prohibited.
  - (c) <u>Wrought Iron/Tubular Steel</u>. Lots located along the perimeter of roadways (*i.e. including the future right-of-way for SH-66*), abutting open spaces, greenbelts and parks shall be required to install a wrought iron or tubular steel fence. Wrought iron/tubular steel fences can be a maximum of six (6) feet in height.
  - (d) <u>Corner Lots</u>. Corner lots fences (*i.e. adjacent to the street*) shall provide masonry columns at 45-feet off center spacing that begins at the rear of the property line. A maximum of six (6) foot solid *board-on-board panel* fence constructed utilizing cedar fencing shall be allowed between the masonry columns along the side and/or rear lot adjacent to a street. In addition, the fencing shall be setback from the side property line adjacent to a street a minimum of five (5) feet. The property owner shall be required to maintain both sides of the fence.
  - (e) <u>Solid Fences (including Wood Fences)</u>. All solid fences shall incorporate a decorative top rail or cap detailing into the design of the fence.
  - (f) <u>Fence in Easements</u>. No fencing shall be constructed in or across a North Texas Municipal Water District (NTMWD) easement and/or an easement of the City of Rockwall.
- (7) Landscape and Hardscape Standards.
  - (a) <u>Landscape</u>. Landscaping shall be reviewed and approved with the PD Site Plan. All Canopy/Shade Trees planted within this development shall be a minimum of four (4) caliper inches in size and all Accent/Ornamental/Under-Story Trees shall be a minimum of four (4) feet in total height. All shrubs shall be a minimum of five (5) gallons in size. Any residential lot that sides or backs to a major roadway where wrought iron/tubular steel fencing is required, shall be required to plant an additional row of shrubs adjacent to the wrought iron/tubular fence within the required 30-foot landscape buffer (*i.e. on the Homeowner's Associations' [HOAs'] property*). These shrubs shall be maintained by the Homeowner's Association (HOA).
  - (b) <u>Landscape Buffers</u>. All landscape buffers and plantings located within the buffers shall be maintained by the Homeowner's Association (HOA).

- (1) <u>Landscape Buffer and Sidewalks (Future SH-66)</u>. A minimum of a 30-foot landscape buffer shall be provided along the future right-of-way for SH-66 (*outside of and beyond any required right-of-way dedication*), and shall incorporate ground cover, a *built-up* berm and shrubbery along the entire length of the frontage. Berms and/or shrubbery shall have a minimum height of 36-inches. In addition, three (3) canopy trees and four (4) accent trees shall be planted per 100-feet of linear frontage. A meandering six (6) foot trail shall be constructed within the 30-foot landscape buffer.
- (2) <u>Landscape Buffer and Sidewalks (E. Williams Street</u>). A minimum of a 30-foot landscape buffer shall be provided along E. Williams Street (*outside of and beyond any required right-of-way dedication*), and shall incorporate ground cover, a *built-up* berm and shrubbery along the entire length of the frontage. Berms and/or shrubbery shall have a minimum height of 30-inches and a maximum height of 48-inches. In addition, three (3) canopy trees and four (4) accent trees shall be planted per 100-feet of linear frontage. A five (5) foot sidewalk shall be constructed within the 30-foot landscape buffer.
- (3) <u>Landscape Buffers (Adjacent to Open Space)</u>. A minimum of a ten (10) foot landscape buffer shall be provided along streets that have frontage on open space. This landscape buffer shall incorporate one (1) canopy tree and one (1) accent tree per 50-feet of linear frontage.
- (c) <u>Street Trees</u>. The Homeowner's Association (HOA) shall be responsible for the maintenance of all street trees and will be required to maintain a minimum of 14-feet vertical clearance height for any trees overhanging a public right-of-way. Street trees shall be planted a minimum of five (5) feet from public water, sanitary sewer and storm lines. All street trees shall be reviewed with the PD Site Plan.
- (d) <u>Residential Lot Landscaping</u>. Prior to the issuance of a Certificate of Occupancy (CO), all residential lots depicted on *Exhibit 'C'* shall be landscaped with a minimum of two (2), four (4) inch caliper canopy trees (as measured per Article 08, Landscape and Fence Standards, of the Unified Development Code [UDC]) within the front yard. In addition, corner lots shall be required to add a minimum of two (2), four (4) inch caliper canopy trees (as measured per Article 08, Landscape and Fence Standards, of the Unified Development Code [UDC]) within the front yard. In addition, corner lots shall be required to add a minimum of two (2), four (4) inch caliper canopy trees (as measured per Article 08, Landscape and Fence Standards, of the Unified Development Code [UDC]) within the side yard facing the street.
- (e) <u>Irrigation Requirements</u>. Irrigation shall be installed for all required landscaping located within common areas, landscape buffers and/or open space. Irrigation installed in these areas shall be designed by a Texas licensed irrigator or landscape architect and shall be maintained by the Homeowner's Association (HOA).
- (f) <u>Hardscape</u>. Hardscape plans indicating the location of all sidewalks and trails shall be reviewed and approved with the *PD Site Plan*.
- (8) <u>Street</u>. All streets (*excluding drives, fire lanes and private parking areas*) shall be built according to City street standards.
- (9) <u>Lighting</u>. Light poles shall not exceed 20-feet in total height (*i.e. base and lighting standard*). All fixtures shall be directed downward and be positioned to contain all light within the development area.

- (10) <u>Sidewalks</u>. All sidewalks adjacent to a street shall be a maximum of two (2) feet inside the right-of-way line and be five (5) feet in overall width.
- (11) <u>Buried Utilities</u>. New distribution power-lines required to serve the Subject Property shall be placed underground, whether such lines are located internally or along the perimeter of the Subject Property, unless otherwise authorized by the City Council. Temporary power-lines constructed across undeveloped portions of the Subject Property to facilitate development phasing and looping may be allowed above ground, but shall not be considered existing lines at the time the area is developed, and if they are to become permanent facilities, such lines shall be placed underground pursuant to this paragraph. Franchise utilities shall be placed within a ten (10) foot public utility easement behind the sidewalk, between the home and the property line.
- (12) <u>Open Space/Public Park</u>. The development shall consist of a minimum of 20% open space (or a minimum of 13.0618-acres -- as calculated using the formula stipulated in the Comprehensive Plan), and generally conform to the Concept Plan contained in Exhibit 'C' of this ordinance.
- (13) <u>Trails</u>. A minimum of a six (6) foot concrete trail system shall be constructed generally in the same location as the trail system depicted in *Exhibit 'C'* of this ordinance. This trail system should connect the residents to the adjacent Harry Myers Park.
- (14) <u>Neighborhood Signage and Enhancements</u>. Permanent subdivision identification signage shall be required at all major entry points for the proposed subdivision. Final design and location of any entry features shall be reviewed and approved with the PD Site Plan; however, the signage should be equal to or better than existing neighborhood signage along John King Boulevard. The developer shall provide enhanced landscaping areas at all entry points to the Subject Property. The final design of these areas shall be provided on the PD Site Plan.
- (15) <u>Homeowner's Association (HOA)</u>. A Homeowner's Association (HOA) shall be created to enforce the restrictions established in accordance with the requirements of Section 38-15 of the Subdivision Regulations contained within the Municipal Code of Ordinances of the City of Rockwall. The HOA shall also maintain all private neighborhood parks, trails, open space and common areas (including drainage facilities), floodplain areas, irrigation, landscaping, screening fences and neighborhood signage associated with this development. These areas are required to be delineated on the PD Site Plan.
- (16) <u>Variances</u>. The variance procedures and standards for approval that are set forth in the Unified Development Code (UDC) shall apply to any application for variances to this ordinance.



## MEMORANDUM

TO:Mary Smith, City ManagerCC:Honorable Mayor and City CouncilFROM:Ryan Miller, Director of Planning and ZoningDATE:September 6, 2022SUBJECT:P2022-038; FINAL PLAT FOR LOT 1, BLOCK A, PARK STATION<br/>ADDITION

Attachments Case Memo Development Application Location Map Final Plat

### Summary/Background Information

Consider a request by Bill Bricker of Columbia Extrusion Corporation for the approval of a *Conveyance Plat* for Lot 1, Block A, Park Station Addition being a 16.26-acre tract of land identified as a Lot 1, Block 1, Indalloy Addition and Tract 31 of the R. Ballard Survey, Abstract No. 29, City of Rockwall, Rockwall County, Texas, zoned Planned Development District 87 (PD-87) for Single-Family 10 (SF-10) District, General Retail (GR) District and Light Industrial (LI) District land uses, located on the southside of E. Washington Street east of the intersection of Park Place Boulevard and E. Washington Street, and take any action necessary.

Action Needed

The City Council is being asked to approve, approve with conditions, or deny the proposed Final Plat.



CITY OF ROCKWALL CITY COUNCIL MEMORANDUM

PLANNING AND ZONING DEPARTMENT 385 S. GOLIAD STREET • ROCKWALL, TX 75087 PHONE: (972) 771-7745 • EMAIL: PLANNING@ROCKWALL.COM

TO:	Mayor and City Council
DATE:	September 13, 2022
APPLICANT:	Bill Bricker; Columbia Extrusion Corporation
CASE NUMBER:	P2022-038; Final Plat for Lot 1, Block A, Park Station Addition

### **SUMMARY**

Consider a request by Bill Bricker of Columbia Extrusion Corporation for the approval of a <u>Conveyance Plat</u> for Lot 1, Block A, Park Station Addition being a 16.26-acre tract of land identified as a Lot 1, Block 1, Indalloy Addition and Tract 31 of the R. Ballard Survey, Abstract No. 29, City of Rockwall, Rockwall County, Texas, zoned Planned Development District 87 (PD-87) for Single-Family 10 (SF-10) District, General Retail (GR) District and Light Industrial (LI) District land uses, located on the southside of E. Washington Street east of the intersection of Park Place Boulevard and E. Washington Street, and take any action necessary.

### PLAT INFORMATION

- ☑ The applicant is requesting the approval of a <u>Final Plat</u> of a 16.26-acre tract of land (*i.e. Lot 1, Block 1, Indalloy Addition and Tract 31 of the R. Ballard Survey, Abstract No. 29*) for the purpose of creating one (1) lot (*i.e. Lot 1, Block A, Park Station Addition*) and dedicating right-of-way for the future alignment of SH-66. This <u>Final Plat</u> also maintains an existing access easement that connects the property to the south of the subject property to E. Washington Street.
- ☑ The subject property was annexed on February 6, 1961 by Ordinance No. 60-01 [A1960-001]. According to the City's historic zoning maps, the subject property has been zoned Light Industrial (LI) District since at least January 3, 1972. On July 14, 2000, the City Council approved a final plat for a portion of this property (*i.e.* 7.409-acres), establishing it as Lot 1, Block 1, Indalloy Addition by Case No. PZ2000-055-01.On November 19, 2018, the City Council approved a change in zoning [Case No. Z2018- 032; Ordinance No. 18-46] from a Light Industrial (LI) District to Planned Development District 87 (PD-87) for Single-Family 10 (SF-10) District, General Retail (GR) District, and Light Industrial (LI) District land uses. On July 15, 2019, the City Council approved a preliminary plat [Case No. P2019-026] for the purpose of establishing a lot layout for a townhome development (*i.e. Park Station, Phase 1*). This preliminary plat expired on July 15, 2020. The subject property is currently vacant with the exception of a private driveway that connects the property south of the subject property to E. Washington Street.
- ☑ The surveyor has completed the majority of the technical revisions requested by staff, and this plat -- conforming to the requirements for plats as stipulated by the Chapter 38, Subdivisions, of the Municipal Code of Ordinances -- is recommended for conditional approval pending the completion of final technical modifications and submittal requirements.
- Conditional approval of this *Final Plat* by the City Council shall constitute approval subject to the conditions stipulated in the *Conditions of Approval* section below.
- ☑ With the exception of the items listed in the *Conditions of Approval* section of this case memo, this plat is in substantial compliance with the requirements of Chapter 38, *Subdivisions*, of the Municipal Code of Ordinances.

### CONDITIONS OF APPROVAL

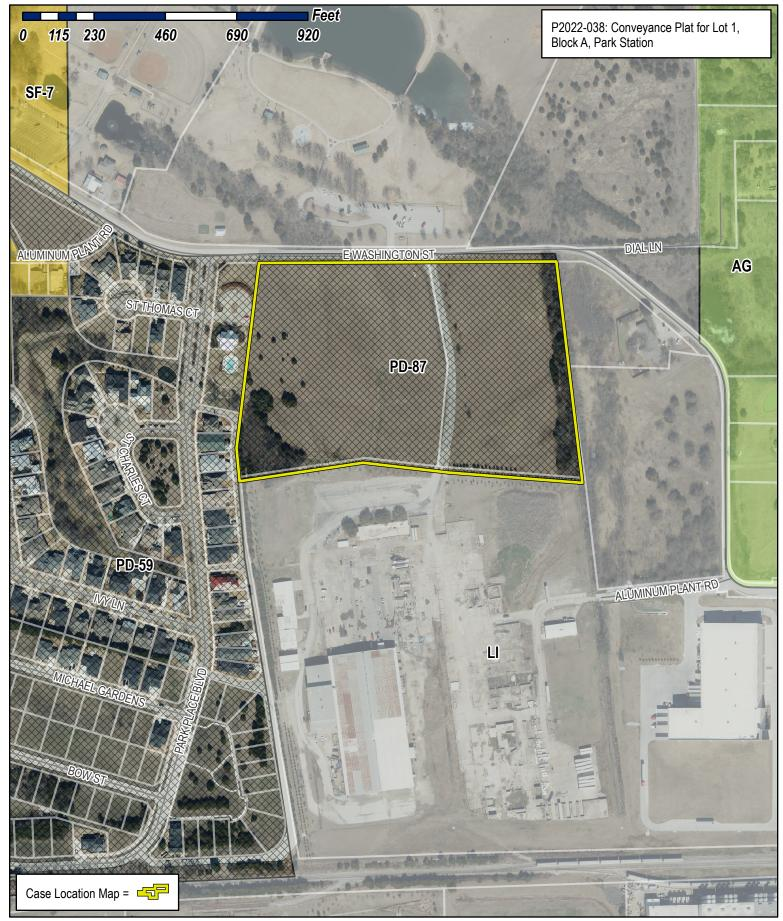
If the City Council chooses to approve the <u>Final Plat</u> for Lot 1, Block A, Park Station Addition, staff would propose the following conditions of approval:

- (1) All technical comments from the Engineering, Planning and Fire Departments shall be addressed prior to the filing of this plat; and,
- (2) Any construction resulting from the approval of this <u>Final Plat</u> shall conform to the requirements set forth by the Unified Development Code (UDC), the International Building Code (IBC), the Rockwall Municipal Code of Ordinances, city adopted engineering and fire codes and with all other applicable regulatory requirements administered and/or enforced by the state and federal government.

### PLANNING AND ZONING COMMISSION

On August 30, 2022, the Planning and Zoning Commission approved a motion to recommend approval of the Final Plat by a vote of 5-0, with Commissioners Conway and Womble absent.

PLATTING APPLICA MASTER PLAT (\$ PRELIMINARY PL FINAL PLAT (\$300.00 REPLAT (\$300.00	3100.00 + \$15.00 ACRE) 1 LAT (\$200.00 + \$15.00 ACRE) 1 <del>0.00 + \$20.00 ACRE) 1</del>	DF DEVELOPME ZONING ZONIN SPEC D PD DE OTHER	NOTE: THE AP CITY UNTIL TH SIGNED BELOW DIRECTOR OF CITY ENGINEE NT REQUEST [S APPLICATION F NG CHANGE (\$2 IFIC USE PERM EVELOPMENT P APPLICATION F	ONING CASE NO. PLICATION IS NOT CONSID E PLANNING DIRECTOR AN V. PLANNING: ELECT ONLY ONE BOXJ EES: 00.00 + \$15.00 ACRE) 1 IT (\$200.00 + \$15.00 ACRE) LANS (\$200.00 + \$15.00 ACRE) EES:	ND CITY ENGINEER HAVE
D PLAT REINSTATE	EMENT REQUEST (\$100.00)	□ VARIA <u>NOTES</u> : 1: IN DETER PER ACRE A 2: A \$1,000.	Mining the fee, ple Mount. For Reque <u>00</u> fee will be ad	/SPECIAL EXCEPTIONS EASE USE THE EXACT ACREAGE ISTS ON LESS THAN ONE ACRE, DED TO THE APPLICATION FE HOUT OR NOT IN COMPLIANCE	WHEN MULTIPLYING BY THE ROUND UP TO ONE (1) ACRE. E FOR ANY REQUEST THAT
PROPERTY INFO	RMATION [PLEASE PRINT]				
ADDRESS	1200 E Washinaton				
SUBDIVISION	1200 E Washington Park Station			LOT	BLOCK
	Washington at Horry Myers	Park			
ZONING, SITE PL	AN AND PLATTING INFORMATION (PLEAS				
			TUSE UNde	elelaped	
PROPOSED ZONING		PROPOSE		1)	
0 ACREAGE				LOTS [PROPOSED]	7
SITE PLANS AND REGARD TO ITS AND	PLATS: BY CHECKING THIS BOX YOU ACKNOWLEDGE TH PPROVAL PROCESS, AND FAILURE TO ADDRESS ANY OF S WIAL OF YOUR CASE.	HAT DUE TO TH	E PASSAGE OF <u>H</u> NTS BY THE DAT	B3167 THE CITY NO LON	GER HAS FLEXIBILITY WITH ELOPMENT CALENDAR WILL
OWNER/APPLICA	NT/AGENT INFORMATION [PLEASE PRINT/CH	ECK THE PRIMA	RY CONTACT/ORI	GINAL SIGNATURES ARE F	REQUIRED]
OWNER	Columbia Extrusion Corporation		CANT San	re	
CONTACT PERSON	Bill Bricker	CONTACT PER			
ADDRESS	305 Peric Place Blvd.	ADDF	RESS		
CITY, STATE & 7IP	Park vall TV 75207	CITY, STATE a	8. 7ID		
PHONE	Rockwall, TX 75087 972-722-2439			214-801-615	7
	bill @ rolventures.com		MAIL	211 001.010	•
NOTARY VERIFIC. BEFORE ME, THE UNDERS		Billi	Bricker	[OWNER]	THE UNDERSIGNED, WHO
S August INFORMATION CONTAINED	AM THE OWNER FOR THE PURPOSE OF THIS APPLICATION; AL , TO COVER THE COST OF THIS APPLICATION, HA , 2022 BY SIGNING THIS APPLICATION, I AGRE WITHIN THIS APPLICATION TO THE PUBLIC. THE CITY IS ON WITH THIS APPLICATION, IF SUCH REPRODUCTION IS ASSO	S BEEN PAID TO T E THAT THE CITY ALSO AUTHORIZ	HE CITY OF ROCK OF ROCKWALL (I. FD AND PERMITT	NALL ON THIS THE E. "CITY") IS AUTHORIZED A ED TO REPRODUCE ANY (	DAY OF
GIVEN UNDER MY HAND A	ND SEAL OF OFFICE ON THIS THE <u>19</u> DAY OF <u>Au</u>	gust	2022	TA	
	OWNER'S SIGNATURE CuBricker	0	1361/23	N	IVA BUEHLER Iotary Public
NOTARY PUBLIC IN AND F			N		# 13099192-5 1. Exp. MAR. 10, 2025
DEV	/ELOPMENT APPLICATION = CITY OF ROCKWALL = 385 SO	UTH GOLIAD ST	REET + ROCKWAL	L, TX 75087 • [P] (972) 77.	1-7745 42

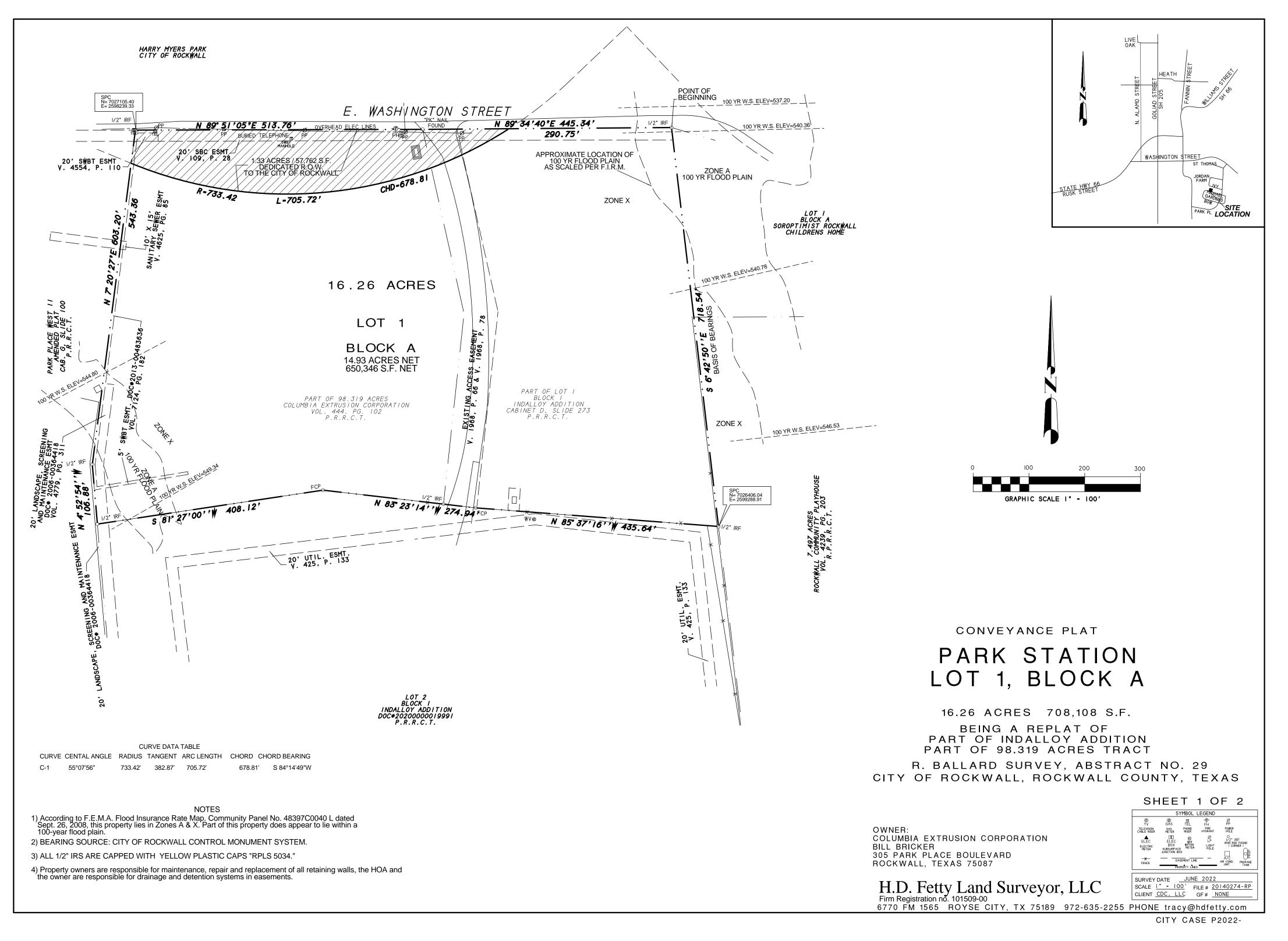




## City of Rockwall

Planning & Zoning Department 385 S. Goliad Street Rockwall, Texas 75032 (P): (972) 771-7745 (W): www.rockwall.com The City of Rockwall GIS maps are continually under development and therefore subject to change without notice. While we endeavor to provide timely and accurate information, we make no guarantees. The City of Rockwall makes no warranty, express or implied, including warranties of merchantability and fitness for a particular purpose. Use of the information is the sole responsibility of the user.





#### OWNER'S CERTIFICATE (Public Dedication)

## STATE OF TEXAS COUNTY OF ROCKWALL

WHEREAS COLUMBIA EXTRUSION CORPORATION, BEING THE OWNER OF A TRACT OF land in the County of Rockwall, State of Texas, said tract being described as follows:

All that certain lot, tract or parcel of land situated in the R. BALLARD SURVEY, ABSTRACT NO. 29, City All that certain lot, tract of parcel of land situlated in the R. BALLARD SURVEY, ABSTRACT NO. 29, City of Rockwall, Rockwall County, Texas, and being a part of Lot 1, Block 1, INDALLOY ADDITION, an Addition to the City of Rockwall, Texas, according to the Plat thereof recorded in Cabinet D, Slide 273 of the Plat Records of Rockwall County, Texas, and also being a part of a 98.319 acres tract of land as described in a Warranty deed from Alumax Aluminum Corporation to Columbia Extrusion Corporation, dated December 22, 1988 and being recorded in Volume 444, Page 102 of the Real Property Records of Rockwall County, Texas, and being more particularly described as follows:

BEGINNING at a 1/2" iron rod found for corner in the south line of E. Washington Street, at the northeast corner of said Lot 1, Block 1, Indalloy Addition;

THENCE S. 06 deg. 42 min. 50 sec. E. along the east boundary of said Lot 1, a distance of 718.54 feet to a 1/2" iron rod found for corner at the northeast corner of Lot 2, Block 1, Indalloy Addition, an Addition to the City of Rockwall, Texas, according to the Replat recorded in Document no. 20200000019991 of the Plat Records of Rockwall County, Texas;

THENCE N. 85 deg. 37 min. 16 sec. W. along the north boundary of said Lot 2, a distance of 435.64 feet to a fence post found for corner;

THENCE N. 83 deg. 23 min. 14 sec. W. along the north boundary of said Lot 2, a distance of 274.94 feet to a fence post found for corner;

THENCE S 81 deg. 27 min. 00 sec. W. along the north boundary of said Lot 2, a distance of 408.12 feet to a 1/2" iron rod found for corner in the east boundary of Park Place West II, an Addition to the City of Rockwall, Texas, according to the Amended plat recorded in Cabinet G. Slide 100 of the Plat Records of Rockwall County, Texas;

THENCE N. 04 deg. 52 min. 54 sec. W. along the east boundary of said Addition, a distance of 106.88 feet to a 1/2" iron rod found for corner

THENCE N. 07 deg. 20 min. 27 sec. E. along the east boundary of said Addition, a distance of 603.20 feet to a 1/2" iron rod found for corner in the south line of E. Washington Street;

THENCE N. 89 deg. 51 min. 05 sec. E. along the south line of E. Washington Street, a distance of 513.76 feet to a P-K Nail found for corner;

THENCE N. 89 deg. 34 min. 40 sec. E. along the south line of E. Washington Street, a distance of 445.34 feet to the POINT OF BEGINNING and containing 708,108 square feet or 16.26 acres of land. NOW, THEREFORE, KNOW ALL MEN BY THESE PRESENTS:

## STATE OF TEXAS COUNTY OF ROCKWALL

We the undersigned owners of the land shown on this plat, and designated herein as PARK STATION LOT 1, BLOCK A, an Addition to the City of Rockwall, Texas, and whose name is subscribed hereto, hereby dedicate to the use of the public forever all streets, alleys, parks, water courses, drains, easements and public places thereon shown on the purpose and consideration therein expressed. I further certify that all other parties who have a mortgage or lien interest in PARK STATION LOT 1, BLOCK A have been notified and signed this plat.

We understand and do hereby reserve the easement strips shown on this plat for the purposes stated and for the mutual use and accommodation of all utilities desiring to use or using same.

We also understand the following;

1. No buildings shall be constructed or placed upon, over, or across the utility easements as described herein.

Any public utility shall have the right to remove and keep removed all or part of any buildings, fences, trees, shrubs, or other growths or improvements which in any way endanger or interfere with construction, maintenance or efficiency of th eir respective system on any of these easement strips; and any public utility shall at all times have the right of ingress or egress to, from and upon the said easement strips for purpose of construction, reconstruction, inspecting, patrolling, maint aning, and either adding to or removing all or part of their respective and the removing the provide respective system without the necessity of, at any time, procuring the permission of anyone.

3. The City of Rockwall will not be responsible for any claims of any nature resulting from or occasioned by the establishment of grade of streets in the subdivision.

4. The developer and subdivision engineer shall bear total responsibility for storm drain improvements.

5. The developer shall be responsible for the necessary facilities to provide drainage patterns and drainage controls such that properties within the drainage area are not adversely affected by storm drainage from the development.

6. No house dwelling unit, or other structure shall be constructed on any lot in this addition by the owner or any other person until the developer and/or owner has complied with all requirements of the Subdivision Regulations of the City of Roc kwall regarding improvements with respect to the entire block on the street or streets on which property abuts, including the actual installation of streets with the required base and paving, curb and gutter, water and paving the construction of the requirements of the required base and paving. and sewer, drainage structures, storm structures, storm sewers, and alleys, all according to the specifications of the City of Rockwall; or

Until an escrow deposit, sufficient to pay for the cost of such improvements, as determined by Until an escrow deposit, sufficient to pay for the cost of such improvements, as determined by the city's engineer and/or city administrator, computed on a private commercial rate basis, has been made with the city secretary, accompanied by an agreement signed by the developer and/or owner, authorizing the city to make such improvements at prevailing private commercial rates, or have the same made by a contractor and pay for the same out of the escrow deposit, should the developer an d/or owner fail or refuse to install the required improvements within the time stated in such written agreement, but in no case shall the City be obligated to make such improvements as the work progresses in making such improvements by making certified requisitions to the city secretary, supported by evidence of work done; or

Until the developer and/or owner files a corporate surety bond with the city secretary in a sum equal to the cost of such improvements for the designated area, guaranteeing the installation thereof within the time stated in the bond, which time shall be fixed by the city council of the City of Rockwall.

7) Property owners are responsible for maintenace, repair and replacement of all retaining walls and drainage and detention systems in easements.

We further acknowledge that the dedications and/or exaction's made herein are proportional development will comport with the present and future growth needs of the City; We, our as a result of the dedication of exaction's made herein.

Bill Bricker for COLUMBIA EXTRUSION CORPORATION

STATE OF TEXAS COUNTY OF ROCKWALL Before me, the undersigned authority, on this day personally appeared Bill Bricker known to me to be the person whose name is subscribed to the foregoing instrument, and acknowledged to me that he executed the same for the purpose and consideration therein stated.

Given upon my hand and seal of office this \_\_\_\_\_day of \_\_\_\_

Notary Public in and for the State of Texas

My Commission Expires:

NOTE: It shall be the policy of the City of Rockwall to withhold issuing building permits until all streets, water, sewer and storm drainage systems have been accepted by the City. The approval of a plat by the City does not constitute any representa tion, assurance or guarantee that any building within such plat shall be approved, authorized or permit therefore issued, as required under Ordinance 83-54.

SURVEYOR'S CERTIFICATE NOW, THEREFORE KNOW ALL MEN BY THESE PRESENTS: THAT I, Harold D. Fetty, III, R.P.L.S. No. 5034, do hereby certify that I prepared this plat from an actual and accurate survey of the land, and that the corner monuments shown there were properly placed under my personal supervision.	$eon \qquad \qquad$
Harold D. Fetty, III Registered Professional Land Surveyor No. 5034	HAROLD D. FETTY III
APPROVED I hereby certify that the above and foregoing plat of PARK STATION LOT 1, BLOCK A, an addition to the City of Rockwall, Texas, was approved by the City Planning Director of the City of Rockwall on the day of, This approval shall be invalid unless the approved plat for such addition is recorded in the office of the County Clerk of Rockwall, County, Texas, within one hundred eighty (180) days from said date of final approval. Said addition shall be subject to all the requirements of the Subdivision Regulations of the City of Rockwall. WITNESS OUR HANDS, this day of	
Director of Planning	
City Engineer Date	
CONVEYANCE PLAT	
conveyance plat PARK STATIO LOT 1, BLOCK	
PARK STATIO	A =. ION ACT ACT NO. 29
PARK STATIO LOT 1, BLOCK 16.26 ACRES 708,108 S.F BEING A REPLAT OF PART OF INDALLOY ADDIT PART OF 98.319 ACRES TR R. BALLARD SURVEY, ABSTR	A =. ION ACT ACT NO. 29

### Teague, Kristy

### Subject:

FW: Appointment Request

From: Tim Herriage Sent: Tuesday, August 23, 2022 2:34 PM To: Teague, Kristy <<u>KTeague@Rockwall.com</u>> Cc: Frank Garza; Fowler, Kevin <<u>KevinFowler@rockwall.com</u>>; Johannesen, Trace <<u>TraceJohannesen@rockwall.com</u>> Subject: Appointment Request Importance: High

I need to address the City Council:

The HPAB is not properly formed, and therefore operating outside of it's authorization. It should be immediately properly filled, or not be allowed to conduct business.

According to my open records request W015824-053122, the board does not comply with item (1) or (3) of the UDC:

UDC: According to the UDC, there are requirements for the make up of the HPAB. I need to know the qualifications of each board member. I need to establish if the board is properly staffed and organized: Term of Office; Qualifications. The members shall be appointed for a term of two (2) years with staggered terms and shall be removable by the City Council. Their terms of office shall expire on the last day of July or when their successor has been appointed. In the event that a vacancy occurs prior to the expiration of a full term, the City Council shall appoint a new member to complete the unexpired term. Any member may be reappointed by the City Council upon completion of a term to which he has been appointed. The membership shall include: (1) An architect, planner or representative of a design profession; (2) A member of the Rockwall County Historical Foundation; (3) A general contractor; (4) An owner of property within a historic district; (5) Three (3) citizens of Rockwall interested in historic preservation.

Regards,

### Tim Herriage

214.607.1227 519 E. I-30 Suite 422 Rockwall, TX 75087



## MEMORANDUM

TO: Mayor and City Council members

FROM: Mary Smith, City Manager

DATE: September 1, 2022

SUBJECT: Fiscal Year 2023 Ad Valorem Taxes and Proposed Budget

For a copy of the proposed budget and associated documents, please visit:

http://www.rockwall.com/meetings.asp#hide1

and click on the 08/25/22 – Budget Work Session link under "2022 Council Meetings & Agendas"

The Council held the budget work session on August 25 and reviewed the Proposed FY2023 Budget in detail. The Proposed budget responds to the pressures high inflation is having on our employees affecting our ability to retain and recruit. It also responds to the escalating prices of materials and delayed timelines for receiving them. The City's sales tax revenue has been stronger than anticipated in FY2022 and while we certainly hope, the trend continues we are projecting flat growth to be conservative.

There are eight new positions funded in the proposed budget including three in the Police department and three in the Fire Department. There is some replacement equipment included in the proposed budget as well as significant investment in our street maintenance of nearly \$3.0 million dollars to be used for repairs to extend the life of our streets.

The Proposed budget reflects tax revenues that assume adoption of the proposed rate that is 5.75 cents less than the current tax rate and below the No New Revenue Tax Rate. The proposed rate is 26.25 cents per hundred dollars of assessed value. This is the lowest tax rate that we can find in our history.

Prior to adoption of the budget, the Charter requires a public hearing. The budget is based on a rate less than the No New Revenue Tax rate and Voter Approval Rate so additional public hearings are not required although the tax rate itself is certainly a subject that may be discussed during the Public Hearing.

If the Council has any changes to be made to the budget draft, those can be discussed at this meeting. The Council will need to vote to advertise the adoption of the proposed 26.25-cent tax rate at the September 19 meeting.

### **CITY OF ROCKWALL**

### ORDINANCE NO. 22-47

AN ORDINANCE OF THE CITY COUNCIL OF THE CITY OF ROCKWALL, TEXAS, AMENDING THE UNIFIED DEVELOPMENT CODE [ORDINANCE NO. 20-02] OF THE CITY OF ROCKWALL, AS HERETOFORE AMENDED, SO AS TO AMEND PLANNED DEVELOPMENT DISTRICT 93 (PD-93) [ORDINANCE NO. 22-22], BEING A 115.80-ACRE TRACT OF LAND IDENTIFIED AS TRACT 4-01 OF THE M. B. JONES SURVEY, ABSTRACT NO. 122, AND TRACTS 13 & 25 AND A PORTION OF TRACTS 10-02, 10-03, 25-1, & 26 OF THE W. M. DALTON SURVEY, ABSTRACT NO. 72 CITY OF ROCKWALL, ROCKWALL COUNTY, TEXAS AND MORE FULLY DESCRIBED HEREIN BY EXHIBIT 'A' AND DEPICTED HEREIN BY EXHIBIT 'B'; PROVIDING FOR SPECIAL CONDITIONS; PROVIDING FOR A PENALTY OF FINE NOT TO EXCEED THE SUM OF TWO THOUSAND DOLLARS (\$2,000.00) FOR EACH OFFENSE: PROVIDING FOR A SEVERABILITY CLAUSE: PROVIDING FOR A **REPEALER CLAUSE; PROVIDING FOR AN EFFECTIVE DATE.** 

**WHEREAS**, the City has received a request by Ryan Joyce of the Michael Joyce Properties on behalf of Mike Peoples for the approval of a zoning change amending Planned Development District 93 (PD-93) [*Ordinance No. 22-22*] to incorporate a 21.83-acre tract of land into the existing 93.97-acre tract of land being identified as Tract 4-01 of the M. B. Jones Survey, Abstract No. 122 and Tracts 13 & 25 and a portion of Tracts 10-02, 10-03, 25-1 & 26 of the W. M. Dalton Survey, Abstract No. 72, City of Rockwall, Rockwall County, Texas, zoned Agricultural (AG) District and Planned Development District 93 (PD-93) for Single-Family 10 (DF-10) District land uses, situated within the SH-66 Overlay (SH-66 OV) District, located south of the intersection of Cornelius Road and FM-1141, and more fully described in *Exhibit 'A'* and depicted in *Exhibit 'B'* of this ordinance, which hereinafter shall be referred to as the *Subject Property* and incorporated by reference herein; and

**WHEREAS**, the Planning and Zoning Commission of the City of Rockwall and the governing body of the City of Rockwall in compliance with the laws of the State of Texas and the ordinances of the City of Rockwall have given the requisite notices by publication and otherwise, and have held public hearings and afforded a full and fair hearing to all property owners generally and to all persons interested in and situated in the affected area, and in the vicinity thereof, and the governing body in the exercise of its legislative discretion, has concluded that Planned Development District 93 (PD-93) [Ordinance No. 22-22] and the Unified Development Code [Ordinance No. 20-02] should be amended as follows:

# NOW, THEREFORE, BE IT ORDAINED BY THE CITY COUNCIL OF THE CITY OF ROCKWALL, TEXAS:

**SECTION 1.** That the approval of this ordinance shall supersede all requirements stipulated in *Ordinance No. 19-08*;

**SECTION 2.** That the *Subject Property* shall be used only in the manner and for the purposes authorized by this Planned Development District Ordinance and the Unified Development Code [*Ordinance No. 20-02*] of the City of Rockwall as heretofore amended, as amended herein by granting this zoning change, and as maybe amended in the future;

**SECTION 3.** That development of the *Subject Property* shall generally be in accordance with the *Concept Plan*, depicted in *Exhibit 'C'* of this ordinance, attached hereto and incorporated herein by reference as *Exhibit 'C'*, which is deemed hereby to be a condition of approval of the amended zoning classification for the *Subject Property*;

**SECTION 4.** That development of the *Subject Property* shall generally be in accordance with the *Density and Development Standards*, outlined in *Exhibit 'D'* of this ordinance, attached hereto and incorporated herein by reference as *Exhibit 'D'*, which is deemed hereby to be a condition of approval of the amended zoning classification for the *Subject Property*;

**SECTION 5.** That a *Master Parks and Open Space Plan* for the *Subject Property*, prepared in accordance with this ordinance and consistent with the *Planned Development Concept Plan* described in *Exhibit 'C'* of this ordinance, shall be considered for approval by the City Council following recommendation of the Parks and Recreation Board.

**SECTION 6.** That development of the *Subject Property* shall be in conformance with the schedule listed below (*except as set forth below with regard to simultaneous processing and approvals*).

- (a) The procedures set forth in the City's subdivision regulations on the date this ordinance is approved by the City, as amended by this ordinance [*including Subsections 5(b) through 5(g) below*], shall be the exclusive procedures applicable to the subdivision and platting of the *Subject Property*.
- (b) The following plans and plats shall be required in the order listed below (except as set forth below with regard to simultaneous processing and approvals). The City Council shall act on an application for a Master Parks and Open Space Plan in accordance with the time period specified in Section 212.009 of the Texas Local Government Code.
  - Master Parks and Open Space Plan
     Master Plat
     Preliminary Plat
     PD Site Plan
     Final Plat
- (c) <u>Master Parks and Open Space Plan</u>. A Master Parks and Open Space Plan for the Subject Property, as depicted in Exhibit 'C' of this ordinance, prepared in accordance with this ordinance, shall be considered for approval by the City Council following recommendation of the Parks and Recreation Board.
- (d) <u>Master Plat</u>. A Master Plat for the Subject Property, as depicted in Exhibit 'C' of this ordinance, shall be submitted and shall identify the proposed timing of each phase of the proposed development. A Master Plat application may be processed by the City concurrently with a Master Parks and Open Space Plan application for the development.
- (e) <u>Preliminary Plat</u>. A Preliminary Plat for each phase of the Subject Property, as depicted in Exhibit 'C' of this ordinance, shall be submitted in accordance with the phasing plan established by the Master Plat and shall include a Treescape Plan for the phase being Preliminary Platted. A Preliminary Plat application may be processed by the City concurrently with a Master Plat and a Master Parks and Open Space Plan application for the development.

- (f) <u>PD Site Plan</u>. A PD Site Plan for each phase of the development of the Subject Property, as depicted in Exhibit 'C' of this ordinance, shall be submitted and shall identify all site/landscape/hardscape plan(s) for all open space, neighborhood parks, trail systems, street buffers and entry features. A PD Site Plan application may be processed by the City concurrently with a Final Plat application for the development.
- (g) *<u>Final Plat</u>*. Prior to the issuance of any building permits, a *Final Plat*, conforming to the *Preliminary Plat*, shall be submitted for approval.

**SECTION 7.** That any person, firm, or corporation violating any of the provisions of this ordinance shall be deemed guilty of a misdemeanor and upon conviction shall be punished by a penalty of fine not to exceed the sum of *Two Thousand Dollars* (\$2,000.00) for each offense and each and every day such offense shall continue shall be deemed to constitute a separate offense;

**SECTION 8.** That if any section, paragraph, or provision of this ordinance or the application of that section, paragraph, or provision to any person, firm, corporation or situation is for any reason judged invalid, the adjudication shall not affect any other section, paragraph, or provision of this ordinance or the application of any other section, paragraph or provision to any other person, firm, corporation or situation, nor shall adjudication affect any other section, paragraph, or provision of the Unified Development Code, and the City Council declares that it would have adopted the valid portions and applications of the ordinance without the invalid parts and to this end the provisions for this ordinance are declared to be severable;

**SECTION 9.** The standards in this ordinance shall control in the event of a conflict between this ordinance and any provision of the Unified Development Code or any provision of the City Code, ordinance, resolution, rule, regulation, or procedure that provides a specific standard that is different from and inconsistent with this ordinance. References to zoning district regulations or other standards in the Unified Development Code (including references to the *Unified Development Code*), and references to overlay districts, in this ordinance or any of the Exhibits hereto are those in effect on the date this ordinance was passed and approved by the City Council of the City of Rockwall, Texas;

**SECTION 10.** That this ordinance shall take effect immediately from and after its passage;

# PASSED AND APPROVED BY THE CITY COUNCIL OF THE CITY OF ROCKWALL, TEXAS, THIS THE $6^{TH}$ DAY OF SEPTEMBER, 2022.

### ATTEST:

Kevin Fowler, Mayor

Kristy Teague, City Secretary

APPROVED AS TO FORM:

Frank J. Garza, City Attorney

1<sup>st</sup> Reading: <u>August 15, 2022</u>

2<sup>nd</sup> Reading: <u>September 6, 2022</u>

*BEING* a tract of land situated in the WILLIAM DALTON SURVEY, ABSTRACT NO. 72 and the M.B. JONES SURVEY, ABSTRACT NO. 122, City of Rockwall, Rockwall County, Texas and being part of that tract of land described in Deed to Mike L. Peoples, as recorded in Volume 850, Page 15, Deed Records, Rockwall County, Texas and being part of that tract of land described as 0.64 Acre Tract in Deed to Mike Peoples, as recorded in Volume 138, Page 106, Deed Records, Rockwall County, Texas and being part of that tract of land described in Deed to Mike Peoples, as recorded in Volume 1679, Page 190, Deed Records, Rockwall County, Texas and being part of that tract of land described in Deed to Mike Peoples, as recorded in Volume 1679, Page 190, Deed Records, Rockwall County, Texas and being part of that tract of land described in Deed to Mike Peoples, as recorded in Volume 1679, Page 196, Deed Records, Rockwall County, Texas and being part of that tract of land described in Deed to Mike Peoples, as recorded in Volume 1679, Page 196, Deed Records, Rockwall County, Texas and being part of that tract of land described in Deed to Mike Peoples, as recorded in Volume 1679, Page 196, Deed Records, Rockwall County, Texas and being part of that tract of land described in Deed to Michael L. Peoples, as recorded in Volume 1081, Page 151, Deed Records, Rockwall County, Texas and being more particularly described as follows:

*BEGINNING* at a <sup>1</sup>/<sub>2</sub>-inch iron rod found in the south line of Farm to Market Road No. 1141, an 80-foot right-of-way, for the northwest corner of said Mike L. Peoples tract recorded in Volume 850, Page 15;

THENCE Easterly, with said south line, the following four (4) courses and distances:

North 83 degrees 33 minutes 49 seconds East, a distance of 62.35 feet to a ½-inch iron rod with a yellow plastic cap stamped "JVC" set for corner at the beginning of a curve to the right having a central angle of 07 degrees 20 minutes, a radius of 2,824.93 feet and a chord bearing and distance of North 86 degrees 53 minutes 49 seconds East, 361.32 feet;

Easterly, with said curve to the right, an arc distance of 361.57 feet to a ½-inch iron rod with a yellow plastic cap stamped "JVC" set for corner;

South 86 degrees 46 minutes 56 seconds East, a distance of 289.88 feet to a ½-inch iron rod with a yellow plastic cap stamped "JVC" set for corner at the beginning of a curve to the left having a central angle of 57 degrees 36 minutes 49 seconds, a radius of 517.68 feet and a chord bearing and distance of North 64 degrees 24 minutes 40 seconds East, 498.90 feet;

Northeasterly, with said curve to the left, an arc distance of 520.55 feet to a ½-inch iron rod with a yellow plastic cap stamped "JVC" set for corner at the intersection of said south line with the south line of Cornelius Road, a 60-foot right-of-way;

*THENCE* North 89 degrees 31 minutes 25 seconds East, leaving said south line of Farm to Market Road No. 1141 and with said south line of Cornelius Road, a distance of 37.01 feet to a ½-inch iron rod with a yellow plastic cap stamped "JVC" set for corner;

*THENCE* South 00 degrees 29 minutes 15 seconds East, leaving said south line and generally with an existing fence, a distance of 300.96 feet to a fence corner post found for corner;

*THENCE* South 61 degrees 44 minutes 36 seconds East, generally with an existing fence, a distance of 134.73 feet to a fence corner post found for corner;

*THENCE* North 00 degrees 05 minutes 20 seconds West, generally with an existing fence, a distance of 152.26 feet to a fence corner post found for an exterior ell corner of that tract of land described in Deed to City of Rockwall, Texas, as recorded in Volume 58, Page 191, Deed Records, Rockwall County, Texas;

*THENCE* North 89 degrees 12 minutes 20 seconds East, with the south line of said City of Rockwall, Texas tract and generally with an existing fence, a distance of 657.00 feet to a fence corner post found for the southeast corner of said City of Rockwall, Texas tract;

*THENCE* South 01 degrees 28 minutes 22 seconds East, a distance of 835.49 feet to a ½-inch iron rod with a yellow plastic cap stamped "JVC" set for the common northwest corner of that tract of land described in Deed to Cain Family Partnership Ltd., as recorded in Document No. 2008-00396788, Deed Records, Rockwall County, Texas and an interior ell corner of said Mike Peoples tract recorded in Volume 1679, Page 196;

THENCE South 01 degrees 35 minutes 19 seconds East, a distance of 1,090.27 feet to a fence corner post found for corner in the common east line of said Michael L. Peoples tract recorded in Volume 1081, Page 151 and west line of said Cain Family Partnership Ltd. tract;

*THENCE* South 83 degrees 16 minutes 15 seconds West, leaving said common line and generally with an existing fence, a distance of 258.34 feet to a fence corner post found for corner;

*THENCE* South 05 degrees 53 minutes 32 seconds East, generally with an existing fence, a distance of 78.43 feet to a ½-inch iron rod with a yellow plastic cap stamped "JVC" set for corner;

*THENCE* South 83 degrees 38 minutes 06 seconds West, a distance of 415.44 feet to a fence corner post found for corner in the common west line of said Michael L. Peoples tract recorded in Volume 1081, Page 151 and east line of said Mike L. Peoples tract recorded in Volume 850, Page 15;

*THENCE* South 01 degrees 18 minutes 41 seconds East, with said common line, a distance of 334.84 feet to a ½-inch iron rod with a yellow plastic cap stamped "JVC" set in the north line of State Highway No. 66, a variable width right-of-way, for the common southeast corner of said Mike L. Peoples tract recorded in Volume 850, Page 15 and southwest corner of said Michael L. Peoples tract recorded in Volume 1081, Page 151;

*THENCE* South 89 degrees 38 minutes 42 seconds West, with said north line, a distance of 241.04 feet to a ½-inch iron rod with a yellow plastic cap stamped "JVC' set for the southeast corner of Lot 1, Block A of LADERA ROCKWALL, an Addition to the City of Rockwall, Rockwall County, Texas according to the Plat thereof recorded in Document No. 20190000016594, Plat Records, Rockwall County, Texas;

THENCE Northwesterly, with the north line of said Lot 1, the following five (5) courses and distances:

North 63 degrees 59 minutes 31 seconds West, leaving said north line of State Highway No. 66, a distance of 347.40 feet to a ½-inch iron rod with a yellow plastic cap stamped "JVC' set for corner;

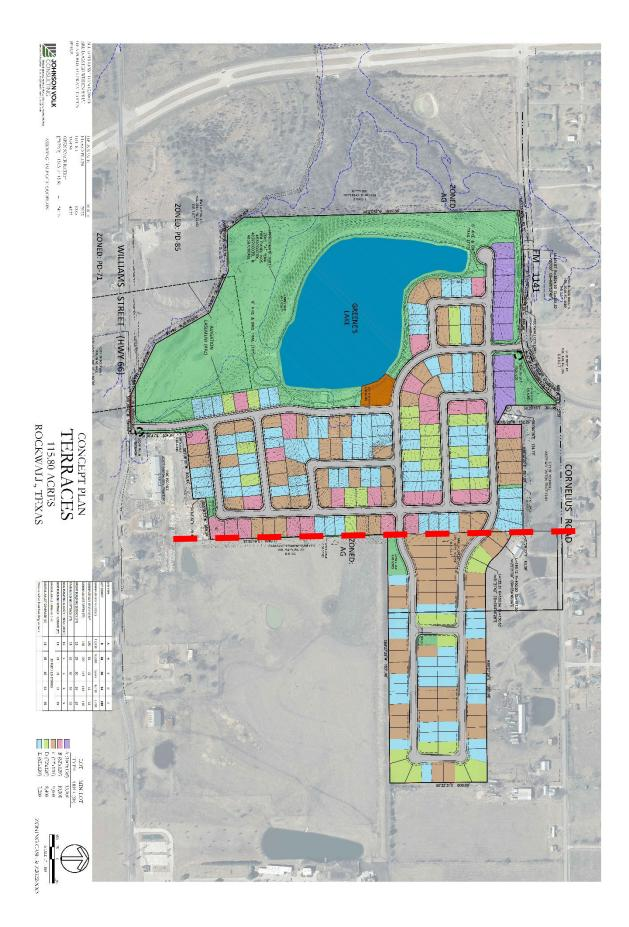
North 29 degrees 59 minutes 31 seconds West, a distance of 384.58 feet to a 1-inch red boundary marker stamped "G&A MCADAMS CO" found for corner;

North 65 degrees 59 minutes 31 seconds West, a distance of 278.64 feet to a 1-inch red boundary marker stamped "G&A MCADAMS CO" found for corner;

South 88 degrees 32 minutes 20 seconds West, a distance of 252.79 feet to a 1-inch red boundary marker stamped "G&A MCADAMS CO" found for corner;

North 37 degrees 46 minutes 31 seconds West, a distance of 128.78 feet to a 1-inch red boundary marker stamped "G&A MCADAMS CO" found in the west line of said Mike L. Peoples tract recorded in Volume 850, Page 15 for an interior ell corner of said Lot 1;

*THENCE* North 01 degrees 27 minutes 52 seconds West, with said west line, a distance of 1,699.38 feet to the *POINT OF BEGINNING* and containing 94.133 acres of land, more or less.



### DENSITY AND DEVELOPMENT STANDARDS.

- (1) <u>Permitted Uses</u>. Unless specifically provided by this Planned Development District ordinance, only those uses permitted within the Single-Family 10 (SF-10) District, as stipulated by the *Permissible Use Charts* contained in Article 04, *Permissible Uses*, of the Unified Development Code (UDC), are allowed on the *Subject Property*.
- (2) <u>Lot Composition and Layout</u>. The lot layout and composition shall generally conform to the Concept Plan depicted in Exhibit 'C' and stated in Table 1, which is as follows:

Lot Type	Minimum Lot Size (FT)	Minimum Lot Size (SF)	Dwelling Units (#)	Dwelling Units (%)
А	100' x 130'	13,000 SF	9	03.42%
В	82' x 120'	10,000 SF	26	09.98%
С	72' x 110'	9,000 SF	86	32.70%
D	72' x 110'	8,400 SF	34	12.93%
E	62' x 110'	7,200 SF	108	41.06%
	Ма	ximum Permitted Units:	263	100.00%

TABLE 1: LOT COMPOSITION

- (3) <u>Variation in Residential Lot Composition</u>. The allocation of single-family residential lot types may deviate from the that in Subsection (2), *Residential Lot Composition and Layout*, of this ordinance provided that the maximum allowed total dwelling units does not exceed <u>263</u> units provided [1] a minimum of 58.94% of the total lot count be comprised of *Lot Types 'A'*, 'B', 'C' & 'D', [2] a minimum of nine (9) *Lot Type 'A'* and 26 *Lot Type 'B'* lots are provided, and [3] a maximum of 41.06% *Lot Type 'E'* lots can be provided.
- (4) <u>Density and Dimensional Requirements</u>. Unless specifically provided by this Planned Development District ordinance, the development standards stipulated by the Single-Family 10 (SF-10) District, as specified by Article 05, *District Development Standards*, of the Unified Development Code (UDC) are applicable to all development on the *Subject Property*. The maximum permissible density for the *Subject Property* shall not exceed <u>2.27</u> dwelling units per gross acre of land; however, in no case should the proposed development exceed <u>263</u> units. All lots shall conform to the standards depicted in *Table 2*, which are as follows:

#### TABLE 2: LOT DIMENSIONAL REQUIREMENTS

Lot Type (see Concept Plan) ►	Α	В	С	D	E
Minimum Lot Width <sup>(1)</sup>	100'	82'	72'	72'	62'
Minimum Lot Depth	130'	120'	115'	110'	110'
Minimum Lot Area	13,000 SF	10,000 SF	9,000 SF	8,400 SF	7,200 SF
Minimum Front Yard Setback <sup>(2), (5) &amp; (6)</sup>	25'	20'	20'	20'	20'
Minimum Side Yard Setback	15'	6'	6'	6'	6'
Minimum Side Yard Setback (Adjacent to a Street) (2), (5) & (7)	15'	15'	15'	15'	15'
Minimum Length of Driveway Pavement	20'	20'	20'	20'	20'
Maximum Height <sup>(3)</sup>	35'	35'	35'	35'	35'
Minimum Rear Yard Setback <sup>(4)</sup>	25'	20'	20'	20'	20'
Minimum Area/Dwelling Unit (SF) [Air-Conditioned Space]	2,400 SF	2,200 SF	2,200 SF	2,200 SF	2,000 SF
Maximum Lot Coverage	45'	45'	45'	65'	65'

General Notes:

- Lots fronting onto curvilinear streets, cul-de-sacs and eyebrows may have the front lot width reduced by 20% as measured at the front property line provided that the lot width will be met at the *Front Yard Building Setback*. Additionally, the lot depth on lots fronting onto curvilinear streets, cul-de-sacs and eyebrows may be reduced by up to ten (10) percent, but shall meet the minimum lot size for each lot type referenced in *Table 1*.
- <sup>2</sup>: The location of the Front Yard Building Setback as measured from the front property line.
- The Maximum Height shall be measured to the eave or top plate (whichever is greater) of the single-family home.
- <sup>4</sup>: The location of the *Rear Yard Building Setback* as measured from the rear property line.
- <sup>5</sup>. Sunrooms, porches, stoops, bay windows, balconies, masonry clad chimneys, eaves and similar architectural features

may encroach beyond the *Front Yard Building Setback* and *Side Yard Building Setback* by up to five (5) feet for any property. A sunroom is an enclosed room no more than 15-feet in width that has glass on at least 50% of each of the encroaching faces.

- 6: J-Swing or Traditional Swing Garages are permitted to encroach into the front yard building setback a minimum of five (5) feet.
- <sup>7</sup>: All Corner Lots that back to a lot that fronts onto the same street that the Corner Lot sides to (*i.e. a Keystone Lot*), shall have a setback that is equal to the front setback of the fronting lot. In addition, no solid fence shall be situated within this setback.
- (5) <u>Building Standards</u>. All development shall adhere to the following building standards:
  - (a) <u>Masonry Requirement</u>. The minimum masonry requirement for the exterior façade of all buildings shall be 90% (excluding dormers and walls over roof areas). For the purposes of this ordinance, the masonry requirement shall be limited to full width brick, natural stone, and cast stone. Cementitious fiberboard (e.g. HardiBoard or Hardy Plank) in a horizontal lap-siding, board-and-batten siding, or a decorative pattern (see examples below) may be used for up to 80% of the masonry requirement; however, administrative from the Director of Planning and Zoning approval may be requested for housing plans that utilize cementitous fiberboard in excess of 80% of the masonry requirement on a case-by-case basis.

### FIGURE 1: EXAMPLES OF CEMENTITIOUS FIBERBOARD



FIGURE 2: EXAMPLES OF BOARD AND BATTEN



FIGURE 3: EXAMPLES OF HORIZONTAL LAP



- (b) <u>Roof Pitch</u>. A minimum of an 8:12 roof pitch is required on all structures with the exception of dormers, sunrooms and porches, which shall have a minimum of a 4:12 roof pitch.
- (c) <u>Garage Orientation and Garage Doors</u>. A total of 20.15% or 53 of the 263 garages may be oriented toward the street in a *Front Entry* garage configuration; however, the front façade of the garage must be situated a minimum of five (5) feet behind the front façade of the primary structure. The remaining 79.85% or 210 garages shall be oriented in a *J-Swing* (or *Traditional Swing*) configuration or be situated a minimum of 20-feet behind the front façade of the home. In addition, all garage configurations shall have upgraded finishes that consist of the following architectural elements: [1] coach lighting, [2] decorative wood doors or wood overlays on insulated metal doors, and [3] driveways that are constructed with ornamental stamped concrete brick pavers, stained finished, or salt finished [see Figures 4-6 for examples of upgraded or enhanced finishes].

FIGURE 4: EXAMPLES OF ENHANCED WOOD GARAGE DOOR



### FIGURE 5: EXAMPLES OF UPGRADED FINISHES







DIVIDED BAYS

CARRIAGE HARDWARE

CEDAR CLADDING

ORNAMENTAL PAVING

<image>

- (6) <u>Anti-Monotony Restrictions</u>. The development shall adhere to the Anti-Monotony Matrix depicted in *Table 3* below (for spacing requirements see Figures 7 & 8 below).

#### TABLE 3: ANTI-MONOTONY MATRIX

Lot Type	Minimum Lot Size	Elevation Features
А	13,000 SF	(1), (2), (3), (4)
В	10,000 SF	(1), (2), (3), (4)
С	9,000 SF	(1), (2), (3), (4)
D	8,400 SF	(1), (2), (3), (4)
E	7,200 SF	(1), (2), (3), (4)

- (a) Identical brick blends or paint colors may not occur on adjacent (*side-by-side*) properties along any block face without at least five (5) intervening homes of differing materials on the same side of the street beginning with the adjacent property and six (6) intervening homes of differing materials on the opposite side of the street.
- (b) Front building elevations shall not repeat along any block face without at least five (5) intervening homes of differing appearance on the same side of the street and six (6) intervening homes of differing appearance on the opposite side of the street. The rear elevation of homes backing to open space, Cornelius Road, FM-1141, or SH-66 shall not repeat without at least five (5) intervening homes of differing appearance. Homes are considered to have a differing appearance if any of the following two (2) items deviate:
  - (1) Number of Stories
  - (2) Permitted Encroachment Type and Layout
  - (3) Roof Type and Layout
  - (4) Articulation of the Front Façade
- (c) Permitted encroachment (*i.e. porches and sunroom*) elevations shall not repeat or be the same along any block face without at least five (5) intervening homes of sufficient dissimilarity on the same side of the street beginning with the home adjacent to the subject property and six (6) intervening homes beginning with the home on the opposite side of the street.
- (d) Each phase of the subdivision will allow for a maximum of four (4) compatible roof colors, and all roof shingles shall be an architectural or dimensional shingle (*3-Tab Roofing Shingles are prohibited*).

FIGURE 7: Properties line up on the opposite side of the street. Where RED is the subject property.

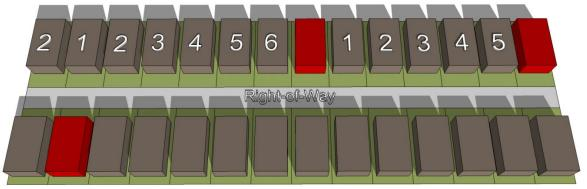
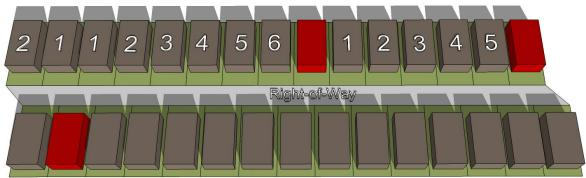


FIGURE 8: Properties do not line up on opposite side of the street. Where RED is the subject property.



- (7) <u>Fencing Standards</u>. All individual residential fencing and walls shall be architecturally compatible with the design, materials and colors of the primary structure on the same lot, and meet the following standards:
  - (a) *Front Yard Fences*. Front yard fences shall be prohibited.
  - (b) <u>Wood Fences</u>. All solid fencing shall be constructed utilizing standard cedar fencing materials (*spruce fencing is prohibited*) that are a minimum of ½-inch or greater in thickness. Fences shall be *board-on-board* panel fence that is constructed a minimum of six (6) feet in height and a maximum of eight (8) feet in height. Posts, fasteners, and bolts shall be formed from hot dipped galvanized or stainless steel. All cedar pickets shall be placed on the public side (*i.e. facing streets, alleys, open space, parks, and/or neighboring properties*). All posts and/or framing shall be placed on the private side (*i.e. facing towards the home*) of the fence. All wood fences shall be smooth finished, free of burs and splinters, and be stained and sealed on both sides of the fence. Painting a fence with oil or latex based paint shall be prohibited.
  - (c) <u>Wrought Iron/Tubular Steel</u>. Lots located along the perimeter of roadways (*i.e. FM-1141*, Cornelius Road, and SH-66), abutting open spaces, greenbelts and parks shall be required to install a wrought iron or tubular steel fence. Wrought iron/tubular steel fences can be a maximum of six (6) feet in height. The Lot Type 'A' lots shall be required to utilize wrought iron/tubular steel fencing.
  - (d) <u>Corner Lots</u>. Corner lots fences (*i.e. adjacent to the street*) shall provide masonry columns at 45-feet off center spacing that begins at the rear of the property line. A maximum of six (6) foot solid *board-on-board panel* fence constructed utilizing cedar fencing shall be allowed between the masonry columns along the side and/or rear lot adjacent to a street. In addition, the fencing shall be setback from the side property line adjacent to a street a minimum of five (5) feet. The property owner shall be required to maintain both sides of the fence.
  - (e) <u>Solid Fences (including Wood Fences)</u>. All solid fences shall incorporate a decorative top rail or cap detailing into the design of the fence.
  - (f) <u>Fence in Easements</u>. No fencing shall be constructed in or across a North Texas Municipal Water District (NTMWD) easement and/or an easement of the City of Rockwall.
  - (g) <u>Additional Fence Requirements</u>. In addition to the abovementioned fence requirements the following additional requirements will need to be met for *Locations* **1** & **2** as depicted on *Exhibit* 'C' of this ordinance.
    - (1) <u>Location</u> **1**. In Location **1**, where the Lot Types 'A' & 'B' lots abut an existing singlefamily home that has an existing six (6) foot or greater wood fence, the wood fence shall be permitted to remain on the shared property line and serve both lots.
    - (2) <u>Location</u> 2. In Location 2, where the lots abut a non-residential land use along the southern property line, a minimum of an eight (8) foot wood fence meeting the requirements of Subsection (b), *Wood Fences*, and Subsection (e), *Solid Fences* (*including Woods Fences*), above shall be constructed. In addition, one (1) row of a

minimum of four (4), four (4) inch caliper Eastern Red Cedar or Leland Cypress trees shall be planted along the rear property line of each property.

- (8) Landscape and Hardscape Standards.
  - (a) <u>Landscape</u>. Landscaping shall be reviewed and approved with the PD Site Plan. All Canopy/Shade Trees planted within this development shall be a minimum of four (4) caliper inches in size and all Accent/Ornamental/Under-Story Trees shall be a minimum of four (4) feet in total height. All shrubs shall be a minimum of five (5) gallons in size. Any residential lot that sides or backs to a major roadway where wrought iron/tubular steel fencing is required, shall be required to plant an additional row of shrubs adjacent to the wrought iron/tubular fence within the required 30-foot landscape buffer (*i.e. on the Homeowner's Associations' [HOAs'] property*). These shrubs shall be maintained by the Homeowner's Association (HOA).
  - (b) <u>Landscape Buffers</u>. All landscape buffers and plantings located within the buffers shall be maintained by the Homeowner's Association (HOA).
    - (1) <u>Landscape Buffer and Sidewalks (FM-1141)</u>. A minimum of a 30-foot landscape buffer shall be provided along FM-1141 (*outside of and beyond any required right-of-way dedication*), and shall incorporate ground cover, a *built-up* berm and shrubbery along the entire length of the frontage. Berms and/or shrubbery shall have a minimum height of 30-inches and a maximum height of 48-inches. In addition, three (3) canopy trees and four (4) accent trees shall be planted per 100-feet of linear frontage. A meandering six (6) foot trail shall be constructed within the 30-foot landscape buffer.
    - (2) <u>Landscape Buffer and Sidewalks (SH-66)</u>. A minimum of a 30-foot landscape buffer shall be provided along SH-66 (*outside of and beyond any required right-of-way dedication*), and shall incorporate ground cover, a *built-up* berm and shrubbery along the entire length of the frontage. Berms and/or shrubbery shall have a minimum height of 30-inches and a maximum height of 48-inches. In addition, three (3) canopy trees and four (4) accent trees shall be planted per 100-feet of linear frontage. A meandering six (6) foot trail shall be constructed within the 30-foot landscape buffer.
    - (3) <u>Landscape Buffers (Adjacent to Open Space)</u>. A minimum of a ten (10) foot landscape buffer shall be provided along streets that have frontage on open space. This landscape buffer shall incorporate one (1) canopy tree and one (1) accent tree per 50-feet of linear frontage.
  - (c) <u>Street Trees</u>. The Homeowner's Association (HOA) shall be responsible for the maintenance of all street trees and will be required to maintain a minimum of 14-feet vertical clearance height for any trees overhanging a public right-of-way. Street trees shall be planted a minimum of five (5) feet from public water, sanitary sewer and storm lines. All street trees shall be reviewed with the PD Site Plan.
  - (d) <u>Residential Lot Landscaping</u>. Prior to the issuance of a Certificate of Occupancy (CO), all residential lots depicted on *Exhibit* 'C' shall be landscaped with a minimum of two (2), four (4) inch caliper canopy trees (as measured per Article 08, Landscape and Fence Standards, of the Unified Development Code [UDC]) within the front yard. In addition,

corner lots shall be required to add a minimum of two (2), four (4) inch caliper canopy trees (as measured per Article 08, Landscape and Fence Standards, of the Unified Development Code [UDC]) within the side yard facing the street.

- (e) <u>Irrigation Requirements</u>. Irrigation shall be installed for all required landscaping located within common areas, landscape buffers and/or open space. Irrigation installed in these areas shall be designed by a Texas licensed irrigator or landscape architect and shall be maintained by the Homeowner's Association (HOA).
- (f) <u>Hardscape</u>. Hardscape plans indicating the location of all sidewalks and trails shall be reviewed and approved with the *PD Site Plan*.
- (9) <u>Street</u>. All streets (*excluding drives, fire lanes and private parking areas*) shall be built according to City street standards.
- (10) <u>Lighting</u>. Light poles shall not exceed 20-feet in total height (*i.e. base and lighting standard*). All fixtures shall be directed downward and be positioned to contain all light within the development area.
- (11) <u>Sidewalks</u>. All sidewalks adjacent to a street shall be a maximum of two (2) feet inside the right-of-way line and be five (5) feet in overall width.
- (12) <u>Buried Utilities</u>. New distribution power-lines required to serve the Subject Property shall be placed underground, whether such lines are located internally or along the perimeter of the Subject Property, unless otherwise authorized by the City Council. Temporary power-lines constructed across undeveloped portions of the Subject Property to facilitate development phasing and looping may be allowed above ground, but shall not be considered existing lines at the time the area is developed, and if they are to become permanent facilities, such lines shall be placed underground pursuant to this paragraph. Franchise utilities shall be placed within a ten (10) foot public utility easement behind the sidewalk, between the home and the property line.
- (13) <u>Open Space/Public Park</u>. The development shall consist of a minimum of 20% open space (or a minimum of 23.16-acres -- as calculated using the formula stipulated in the Comprehensive Plan), and generally conform to the Concept Plan contained in Exhibit 'C' of this ordinance. For the 182 lots associated with Phase 1 of the subdivision (i.e. the portion of the subdivision shown east of the redline dashed in Exhibit 'C'), the developer shall be required to use the pro-rata equipment and cash-in-lieu of land fees -- in the amounts stipulated by the Parkland Dedication Ordinance -- to establish a public park with amenities on the four (4) acre tract of land (*i.e. Tract 13-01 of the W. M. Dalton Survey, Abstract 72*) owned by the City of Rockwall adjacent to Cornelius Road. Amenities for this public park shall include irrigation, parking, a playground, walking trails, and benches. All equipment and improvements within the public park shall be built to the specifications stipulated by the Director of Parks and Recreation, and shall be provided by the developer in conjunction with the development of the proposed subdivision. Funds provided by the developer shall not be required to exceed the fees required through the Parkland Dedication Ordinance. Plans for the proposed public park shall be reviewed and recommended by the Parks and Recreation Board and approved by the City Council with the Preliminary Plat/Master Parks and Open Space Plan. In the event that the design of the public park cannot be agreed up by the Developer and the City of Rockwall, the Developer shall have the ability to satisfy the fees through the normal payment method dictated by the Parkland Dedication Ordinance.

For the lots on *Phase 2* of the subdivision (*i.e. the portion of the subdivision shown west of the redline dashed in Exhibit 'C'*), the *Developer* shall satisfy the fees through the normal payment method dictated by the *Parkland Dedication Ordinance*.

- (14) <u>*Trails.*</u> A minimum of a six (6) foot concrete trail system shall be constructed generally in the same location as the trail system depicted in *Exhibit* 'C' of this ordinance.
- (15) <u>Neighborhood Signage and Enhancements</u>. Permanent subdivision identification signage shall be required at all major entry points for the proposed subdivision. Final design and location of any entry features shall be reviewed and approved with the *PD Site Plan*; however, the signage should be equal to or better than the representative signage depicted in *Exhibit 'C'*. The developer shall provide enhanced landscaping areas at all entry points to the *Subject Property*. The final design of these areas shall be provided on the *PD Site Plan*.
- (16) <u>Homeowner's Association (HOA)</u>. A Homeowner's Association (HOA) shall be created to enforce the restrictions established in accordance with the requirements of Section 38-15 of the Subdivision Regulations contained within the Municipal Code of Ordinances of the City of Rockwall. The HOA shall also maintain all private neighborhood parks, trails, open space and common areas (including drainage facilities), floodplain areas, irrigation, landscaping, screening fences and neighborhood signage associated with this development. These areas are required to be delineated on the PD Site Plan.
- (17) <u>Variances</u>. The variance procedures and standards for approval that are set forth in the Unified Development Code (UDC) shall apply to any application for variances to this ordinance.



### MEMORANDUM

то:	Honorable Mayor and City Council Members
FROM:	Kristy Teague, City Secretary / Assistant to the City Manager
DATE:	September 2, 2022
SUBJECT:	Appointment of Students to YAC Program for 2021-2022 School Year

Councilmembers Campbell and Jorif currently serve as the City Council liaisons for the Rockwall Youth Advisory Council (YAC) program. On Thurs., Sept. 1 Councilmember Jorif, Assistant to the City Secretary, Margaret Delaney, four incumbent YAC students, and I held brief interviews with 11 applicants. Seven of the eight incumbent YAC students have expressed a desire to return to the program and participate again this school year. So there are five (5) vacancies to fill.

Selecting a slate of students to recommend for appointment among such impressive applicants continues to be quite a challenge year-to-year. The City always attracts more bright, truly good applicants (numbers-wise) than there are available seats to fill. For various reasons, the City of Rockwall limits participation in the YAC program to twelve (12) students annually.

When vetting applicants, the interview panel considers several factors, with an emphasis being placed on giving preference to students who reside within our own city limits. Based on the most recent interview and selection process, the interview panel, along with Councilmembers Campbell and Jorif, are putting forth the following slate of students for consideration by the full Council at this time (see next page). It should be noted that regarding the two returning students who live in Fate and the one returning student who lives in Heath, I will reach out to city management in those cities to seek financial sponsorship for those three students. Both cities have traditionally been willing to fulfill sponsorships (\$250/student) for students selected who live in their cities.

Councilmember Campbell, Councilmember Jorif, and/or I will be happy to answer any questions Council may have pertaining to the recommended appointments and/or the YAC program in general at the meeting Tuesday evening.

On behalf of the interview panel, thank you for your consideration of this slate of students:

### PROPOSED YAC APPOINTEES 2022-2023 School Year

Youth Advisory			
Council	First	Last	City of
(Grade / School)	Name	Name	Residence
Senior (RHS)	Morgan	Crosby	Rockwall
Senior (RHS)	Jaxson	Stuart	Rockwall
Senior (KitS)	Juxaon	Stuart	Rockwai
Junior (RHS)	Miriam	Gamez	Fate
1		1. h.	
Junior (RHS)	Maddoc	Johnson	Rockwall
Sophomore (RHHS)	Keaton	Steen	Heath
		Fumey-	
Senior (RHHS)	Karmen	Nassah	Fate
Junior (RHS)	Emily	Nielsen	Rockwall
	Linny	Nicisch	Rockwall
Sophomore (RHS)	Contessa	Barron	Rockwall
	lamaa	Martinar	Declausell
Junior (RHHS)	James	Martinez	Rockwall
Junior (RHS)	Payton	Larson	Rockwall
			_
Sophomore (RHS)	Kaylen	Pruitt	Rockwall
Freshman (RHS)	Bethellen	McReynolds	Rockwall
		morceynolds	Rookwan
Gray = New 2022-202	23 Students		



## MEMORANDUM

TO:Mary Smith, City ManagerCC:Honorable Mayor and City CouncilFROM:Kristy TeagueDATE:September 6, 2022SUBJECT:BOARDS & COMMISSIONS (RE)APPTS.

Attachments

Summary/Background Information

Council has been provided a list of boards/commissions that have associated (re)appointments needed. Staff is available to assist, if necessary.

Action Needed



# Building Inspections Department <u>Monthly Report</u>

## July 2022

## **Permits**

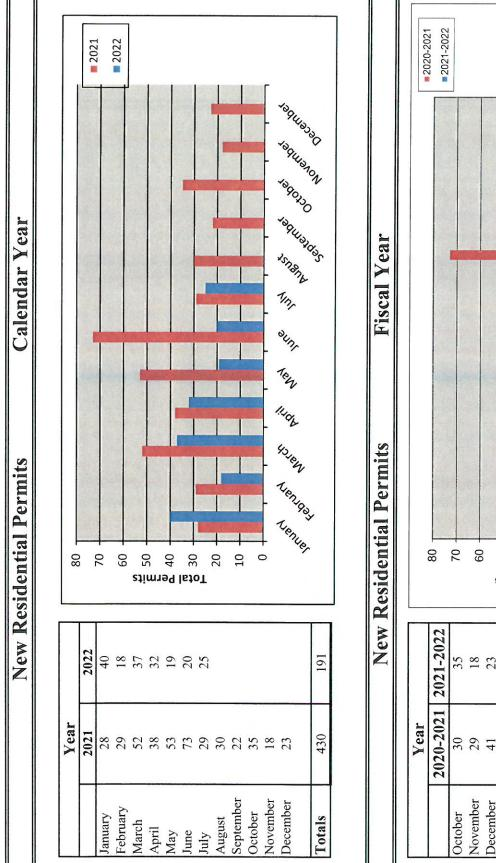
Total Permits Issued:	<b>355</b>
Building Permits:	32
Contractor Permits:	323
Total Commercial Permit Values:	<b>\$11,410,240.58</b>
Building Permits:	\$9,120,000.00
Contractor Permits:	\$2,290,240.58
Total Fees Collected:	<b>\$416,616.46</b>
Building Permits:	\$357,097.86
Contractor Permits:	\$59,518.60

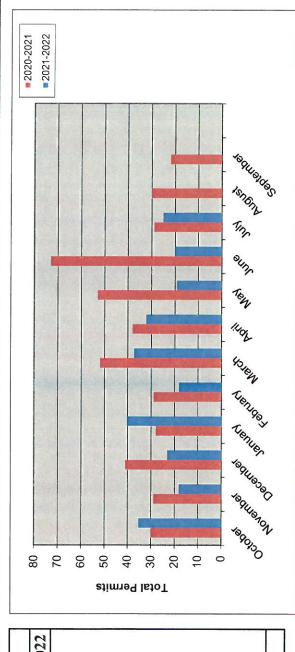
### **Board of Adjustment**

**Board of Adjustment Cases:** 

#### City of Rockwall PERMITS ISSUED - Summary by Type and Subtype For the Period 7/1/2022 to 7/31/2022

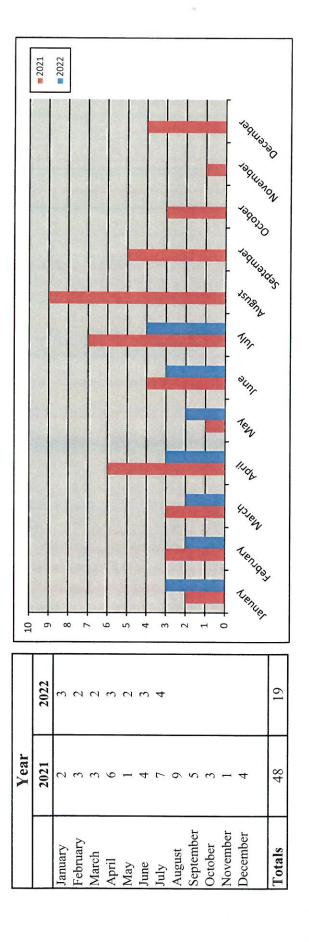
Type/Subtype	# of Permits Issued	Valuation of Work	Fees Charged
Commercial Building Permit	46	\$11,410,240.58	\$227,405.83
Addition	2	45,000.00	\$604.75
Certificate of Occupancy	11	718,400.00	\$838.50
Electrical Permit	3	45,000.00	\$691.85
Fence Permit	1		\$51.00
Irrigation Permit	2		\$17,655.87
Mechanical Permit	1	19,000.00	\$318.75
New Construction	3	9,075,000.00	\$196,243.95
Plumbing Permit	2	1,500.00	\$219.55
Remodel	4	1,186,480.00	\$8,258.61
Roofing Permit	7	265,583.26	\$535.50
Sign Permit	8	54,277.32	\$1,375.50
Temporary Certificate of Occupancy	2		\$612.00
Residential Building Permit	309		\$189,210.63
Addition	2		\$496.34
Concrete Permit	4		\$341.74
Deck Permit	1		\$0.00
Driveway Permit	3		\$580.63
Electrical Permit	11		\$1,514.09
Fence Permit	35		\$1,770.00
Irrigation Permit	32		\$2,419.50
Mechanical Permit	34		\$4,073.50
New Single Family Residential	25		\$159,752.82
Patio Cover/Pergola	10		\$1,300.70
Plumbing Permit	39		\$3,133.50
Pool	14		\$2,209.00
Remodel	2		\$1,143.62
Retaining Wall Permit	6		\$305.00
Roofing Permit	66		\$5,041.50
Solar Panel Permit	12		\$4,469.69
Takeline - Seawall	3		\$153.00
Window & Door Permit	10		\$506.00
Totals:	355		\$416,616.46

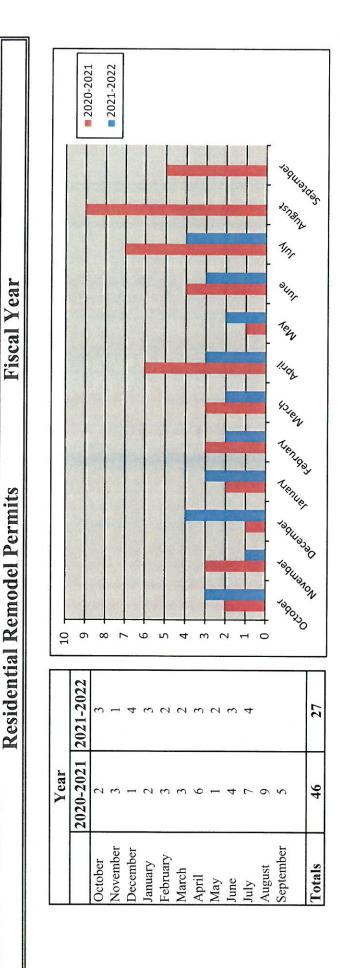


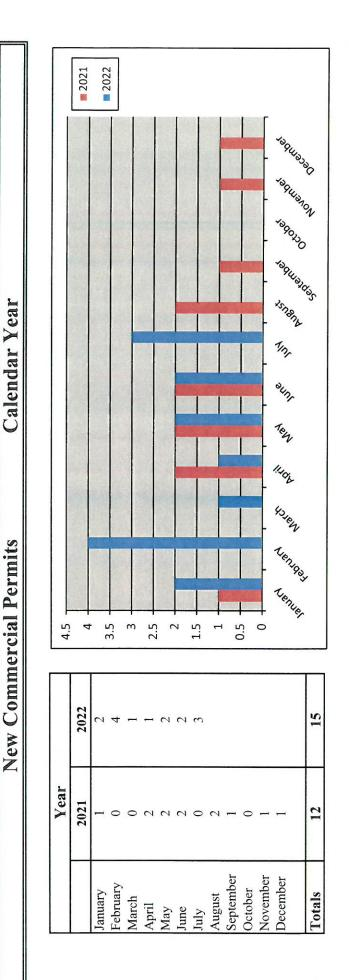


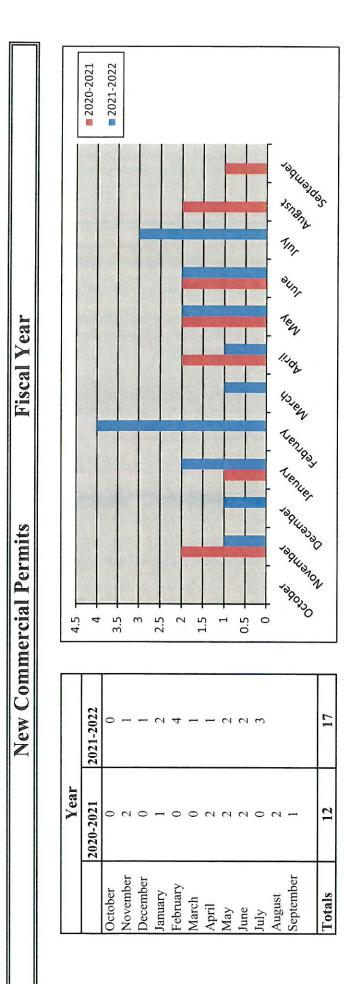
	Year	
	2020-2021	2021-2022
October	30	35
November	29	18
December	41	23
January	28	40
February	29	18
March	52	37
April	38	32
May	53	19
June	73	20
July	29	25
August	30	
September	22	
Totals	454	267

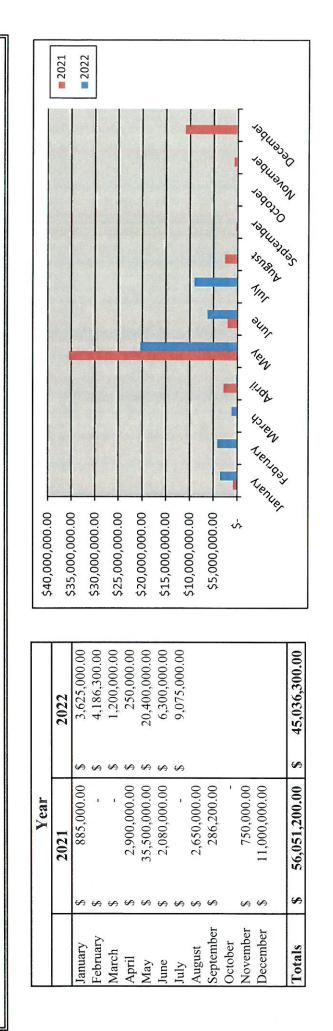
Residential Remodel Permits Calendar Year





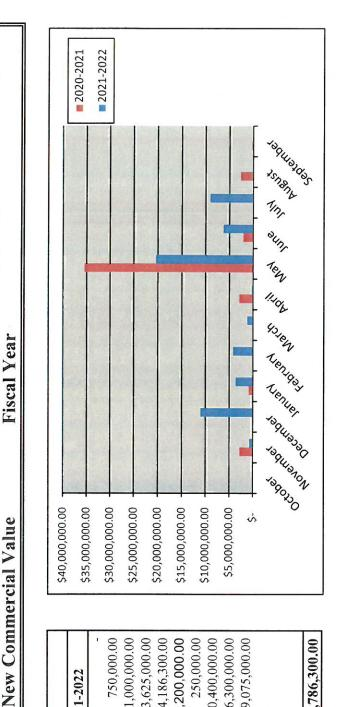




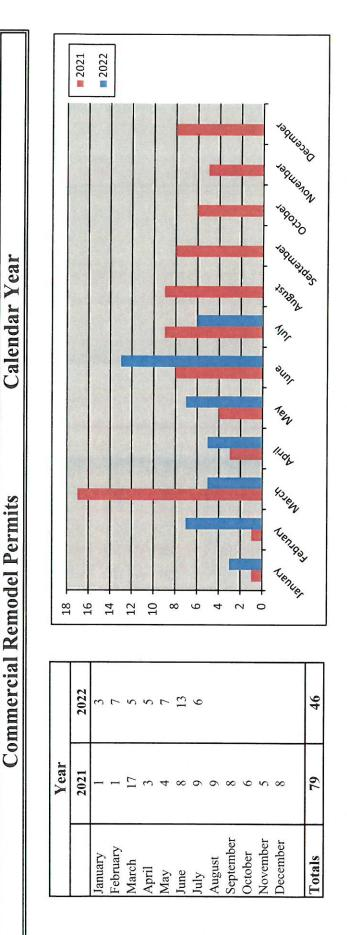


Calendar Year

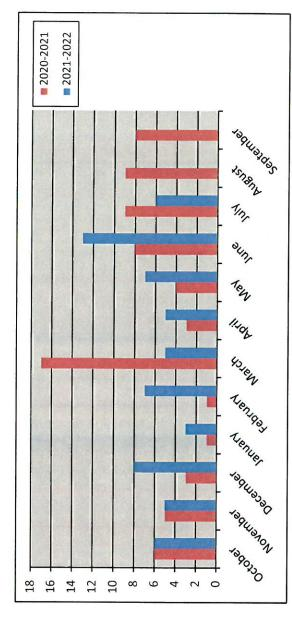
New Commercial Value



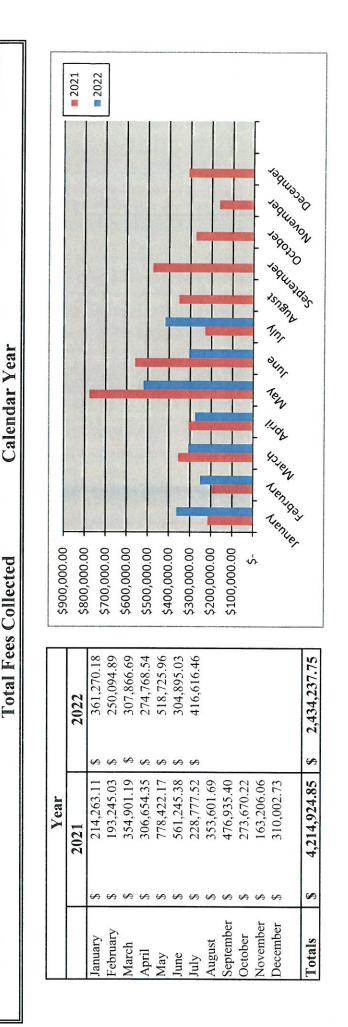
		Year		
		2020-2021		2021-2022
October	\$	1		
November	\$	2,800,000.00	S	750,000.00
December	\$	1	δ	11,000,000.00
January	\$	885,000.00	Ś	3,625,000.00
February	\$	1	\$	4,186,300.00
March	φ	1	θ	1,200,000.00
April	\$	2,900,000.00	∽	250,000.00
May	\$	35,500,000.00	∽	20,400,000.00
June	Ś	2,080,000.00	\$	6,300,000.00
July	⇔	1	\$	9,075,000.00
August	\$	2,650,000.00		
September	\$	286,200.00		
Totals	se.	47.101.200.00	s.	56.786.300.00

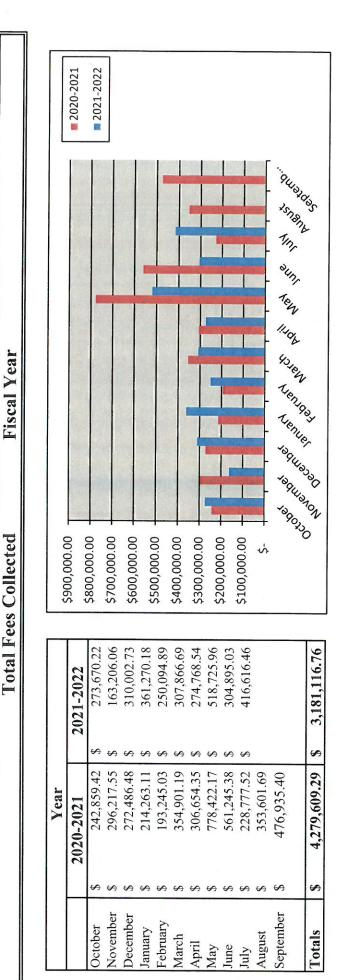






	Year	
	2020-2021	2021-2022
October	9	9
November	5	5
December	С	8
January	1	ю
February	1	7
March	17	5
April	ŝ	5
May	4	7
June	8	13
July	6	9
August	6	
September	8	
Totals	74	65





## City of Rockwall

### Page 1

9:49:38AM

## PERMITS ISSUED For the Period 7/1/2022 to 7/31/2022

Permit Number Application Date Issue Date	Permit Type Subtype Status of Permit	Site Address Parcel Number Subdivision Name Plan Number	Valuation	Total Fees Total SQF	
COM2022-2667	Commercial Building Permit		The second s		
05/09/2022	Certificate of Occupancy	2707 MARKET CENTER		\$75.00	\$75.00
07/25/2022	ISSUED	DR, ROCKWALL, 75032		9,531.0	0
Contact Type	Contact Name Business Phone	Contact Address			
Business Owner	Dollar General Corp 205-404-1035	100 Mission Ridge	Goodlettsville	e TN	37072
Property Owner	ROCKWALL DUNHILL LLC	3100 MONTICELLO AVE, S.300	Dallas	ТХ	75205
Inspection Repor	t C Bill Slater				
Contact	Joseph Gechijian				
Contractors					
COM2022-2795	Commercial Building Permit				
05/12/2022	Certificate of Occupancy	1910 ALPHA DR, SUITE		\$76.50	\$76.50
07/20/2022	ISSUED	100, ROCKWALL, 75087	120,000.00		.0C
Contact Type	Contact Name Business Phone	Contact Address			
Business Owner	Heritage Landscape Supply	1910 Alpha Dr	Rockwall	ТХ	75087
Property Owner	ROCKWALL URBAN INDUSTRIAL LP	13150 COIT RDM STE 205	Dallas	ТХ	75240
Inspection Report	t(Bret Maloney				
Contractors					
COM2022-2969	Commercial Building Permit				
05/18/2022	Certificate of Occupancy	3045 N GOLIAD ST #106,		\$76.50	\$76.50
07/19/2022	ISSUED	ROCKWALL TX 75087		960.00	
Contact Type	Contact Name Business Phone	Contact Address			
Business Owner	Phoenix Nutrition 945-217-9488	3045 N Goliad	Rockwall	ТХ	75087
Property Owner	Abdul Khan	1002 Creekwod Dr	Garland	ТΧ	75044
Contractors					

9:49:38AM

### City of Rockwall

### Page 2

PERMITS ISSUED

## For the Period 7/1/2022 to 7/31/2022

Permit Number Application Date Issue Date	Permit Type Subtype Status of Permit	Site Address Parcel Number Subdivision Name Plan Number	Valuation	Total Fees Total SQFT	Fees Paid
COM2022-3285	Commercial Building Permit	он на страница на страница на страница При при при при при при при при при при п			
06/01/2022	Certificate of Occupancy	177-179-181 COUNTY		\$76.50	\$76.50
07/08/2022	ISSUED	LINE RD, ROCKWALL, 75032		3,750.00	)
Contact Type	Contact Name Business Phone	Contact Address			
Business Owner	Quaint Kempf 972-804-6031	181 County Line Rd	Rockwall	ТХ	75032
Property Owner	Rex Kelly	339 County Line Rd.	Rockwall	ТХ	75032
Contractors					
COM2022-3441	Commercial Building Permit				
06/07/2022	Certificate of Occupancy	1905 ALPHA DR, SUITE		\$76.50	\$76.50
07/13/2022 ISSUED		150, ROCKWALL, 75087		4,806.00	
Contact Type	Contact Name Business Phone	Contact Address			
Business Owner	Larry & Sharon Huppert and <del>ଅଭିବା</del> ଣ <b>ଖ ପି3ତି</b> ନey O'Brien	1905 Alpha Drive, Suite 160	Rockwall	ТХ	75087
Property Owner	ROCKWALL URBAN INDUSTRIAL LP	13150 COIT RDM STE 205	Dallas	ТХ	75240
Contact	Sharon Huppert				
Contractors					
COM2022-3534	Commercial Building Permit				
06/10/2022	Certificate of Occupancy	408 S GOLIAD ST		\$76.50	\$76.50
07/27/2022	ISSUED			3,951.00	
Contact Type	Contact Name Business Phone	Contact Address			
Business Owner	Rockwall Rotary Foundation 214-715-7790	408 S. Goliad St	Rockwall	ТХ	75087
Property Owner	Rockwall Rotary Foundation	PO Box 446	Rockwall	ТХ	75087
Contractors					
COM2022-3710	Commercial Building Permit				
06/16/2022	Certificate of Occupancy	2823 MARKET CENTER	\$718,400.00	\$75.00	\$75.00
07/13/2022	ISSUED	DR		3,600.00	

### City of Rockwall

## 9:49:38AM

## PERMITS ISSUED For the Period 7/1/2022 to 7/31/2022

Page 3	3
--------	---

Permit Number Application Date Issue Date Contact Type	Permit Type Subtype Status of Permit Contact Name	Site Address Parcel Number Subdivision Name Plan Number	Valuation	Total Fees Total SQFT	Fees Paid
	Business Phone	Contact Address			
Applicant	Donnie Lotz	8400 Belleview Dr., Suite 140	Plano	ТХ	75024
Property Owner	Clear Choice Imaging of Rockwall	2823 Market Center	Rockwall	ТХ	75032
Inspection Repor	t C Devin Jones	8400 Belleview Drive, Suite 140	Plano	ТХ	75024
Contractors					
Contact Type	Contact Name Business Phone	Contact Address			
Applicant	Donnie Lotz	8400 Belleview Dr., Suite 140	Plano	ТХ	75024
Property Owner	Clear Choice Imaging of Rockwall	2823 Market Center	Rockwall	ТХ	75032
Inspection Report	C Devin Jones	8400 Belleview Drive, Suite 140	Plano	тх	75024
Contractors					
OM2022-3721	Commercial Building Permit				C
06/16/2022	Certificate of Occupancy	231 RANCH TRL		\$76.50	\$76.50
07/12/2022	ISSUED			4,800.00	
Contact Type	Contact Name Business Phone	Contact Address			
Business Owner	Justin Webb 214-502-1021	5763 TX 205	Rockwall	ТХ	75032
Property Owner	Justin Webb	5763 TX 205	Rockwall	тх	75032
Contractors					
OM2022-3925	Commercial Building Permit				
06/24/2022	Temporary Certificate of Occ	cupancy 2600 LAKEFRONT TRL		\$306.00	\$306.00
07/06/2022	PENDREVIEW			369,013.0	C

#### City of Rockwall

### Page 4

## 9:49:38AM

## PERMITS ISSUED For the Period 7/1/2022 to 7/31/2022

Permit Number Application Date Issue Date Contact Type	Permit Type Subtype Status of Permit Contact Name Business Phone	Site Address Parcel Number Subdivision Name Plan Number Contact Address	Valuation	Total Fees Total SQFT	Fees Paid
Business Owner	PegasusAblon 214-389-6900	8222 Douglas Ave	Dallas	ТХ	75225
Property Owner	James Ziegler	8222 Douglas Ave	Dallas	ТХ	75225
Inspection Report	C Cal Smith	3710 Rawlins St, S. 1510	Dallas	ТХ	75219

#### Contractors

COM2022-4006	Commercial Building Permit				an a
06/28/2022	Certificate of Occupancy	1200 E WASHINGTON		\$76.50	\$76.50
07/27/2022	ISSUED	ST, 400, ROCKWALL, TX, 75087		120,506	0.0C
Contact Type	Contact Name Business Phone	Contact Address			
Business Owner	SPR Packaging 469-314-1600	1200 E Washington St	Rockwall	тх	75087
Property Owner	AlvaPlast US Development	1480 Justin Rd	Rockwall	тх	75087

### Contractors

COM2022-4278	Commercial Building Permit		
07/08/2022	Certificate of Occupancy	2135 RIDGE RD, 103.	\$76.50 \$76.50
07/08/2022	ISSUED	ROCKWALL, TX, 75087	1,490.00
Contact Type	Contact Name Business Phone	Contact Address	
Business Owner	Waleed Zafar 469-769-1390	2135 Ridge Rd, Suite 103	Rockwall TX 75087
Property Owner	MFR PROPERTIES LLC AND YELLOW JACKET PLAZA LLC	28632 ROADSIDE DR, S. 270	Agoura Hills CA 91301
Contractors			
COM2022-4288	Commercial Building Permit		
07/08/2022	Certificate of Occupancy	718 E INTERSTATE 30	\$76.50 \$76.50
07/18/2022	ISSUED		1,300.00

78

9:49:38AM

## City of Rockwall

### PERMITS ISSUED

### For the Period 7/1/2022 to 7/31/2022

Permit Number Application Date Issue Date Contact Type	Permit Type Subtype Status of Permit Contact Name Business Phone	Site Address Parcel Number Subdivision Name Plan Number Contact Address	Valuation	Total Fees Total SQFT	Fees Paid
Business Owner	Kim Combs 972-722-5840	718 E Interstate 30	Rockwall	ТХ	75087
Property Owner	HP Rockwall	7557 Rambler Rd	Dallas	ТХ	75231
Contractors					
COM2022-4621	Commercial Building	Permit			20 <del>- 19 - 19 - 19 - 19 - 19 - 19 - 19 - 1</del>
07/26/2022	Temporary Certificate of Occupancy 3068 N GOLIAD ST			\$306.00	\$306.00
07/28/2022	ISSUED		-	13,510.00	
Contact Type	Contact Name Business Phone	Contact Address			
Business Owner	Arshad Nizam 214-585-8356	3068 N Goliad St	Rockwall	ТХ	75087
Property Owner	Arshad Nizam	401 Central Parkway	Allen	ТХ	75013
Applicant	Will Delaney	2560 Technology Dr. Ste 100	Plano	ТХ	75074
-					

## Contractors

14

Total Valuation: \$1,436,800.00 Total Fees: \$1,525.50 Total Fees Paid: \$1,525.50



## July 2022 Monthly Report

## Top 10 N

550 Smoke Detector Battery Change/Install 733 Smoke detector activation due to malfunction 735 Alarm system sounded due to malfunction 743 Smoke detector activation, no fire - unintentional 412 Gas leak (natural gas or LPG) 322 Motor vehicle accident with injuries 622 No incident found on arrival at dispatch address 611 Dispatched & canceled en route 324 Motor vehicle accident with no injuries. 311 Medical assist, assist EMS crew

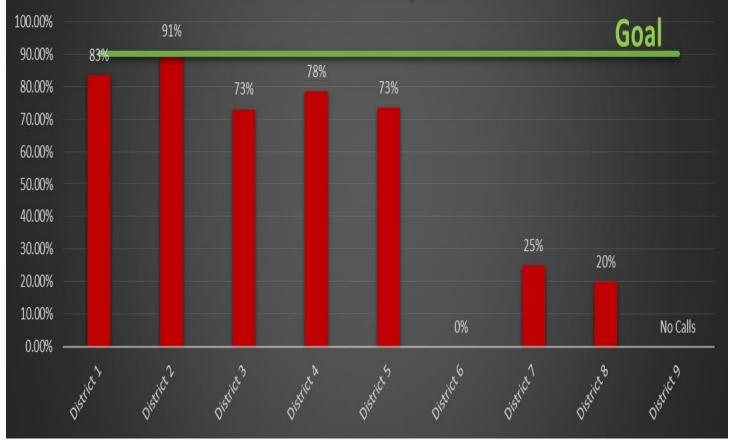
FIRS	Call	Types			
E					
E					
E					
E					
0	50	100	150	200	250

All Calls By NFIRS Call Type	T Incident Count
100 Fire, other	1
111 Building fire	2
131 Passenger vehicle fire (cars, pickups, SUV's)	1
134 Water vehicle fire	1
140 OTHER Natural vegetation fire	1
143 Grass fire	4
150 OTHER Outside rubbish fire	1
154 Dumpster or other outside trash receptacle fire	2
251 Excessive heat, scorch burns with no ignition	1
311 Medical assist, assist EMS crew	210
322 Motor vehicle accident with injuries	18
323 Motor vehicle/pedestrian accident (MV Ped)	1
324 Motor vehicle accident with no injuries.	25
342 Search for person in water	1
352 Extrication of victim(s) from vehicle	1
365 Watercraft rescue	2
412 Gas leak (natural gas or LPG)	12
424 Carbon monoxide incident	1
440 Electrical wiring/equipment problem, other	1
441 Heat from short circuit (wiring), defective/worn	1
442 Overheated motor	1
444 Power line down	2
445 Arcing, shorted electrical equipment	3
520 Water problem, other	1
522 Water or steam leak	1
550 Smoke Detector Battery Change/Install	8
553 Public service	1
611 Dispatched & canceled en route	22
622 No incident found on arrival at dispatch address	19
631 Authorized controlled burning	1
651 Smoke scare, odor of smoke	5
700 False alarm or false call, other	1
714 Central station, malicious false alarm	1
715 Local alarm system, malicious false alarm	1
730 System malfunction, other	3
731 Sprinkler activation due to malfunction	1
733 Smoke detector activation due to malfunction	8
735 Alarm system sounded due to malfunction	10
736 CO detector activation due to malfunction	4
741 Sprinkler activation, no fire - unintentional	2
743 Smoke detector activation, no fire - unintentiona	al 12
745 Alarm system activation, no fire - unintentional	7
Grand Total	401

## July 2022 Dispatch to Arrival Analysis

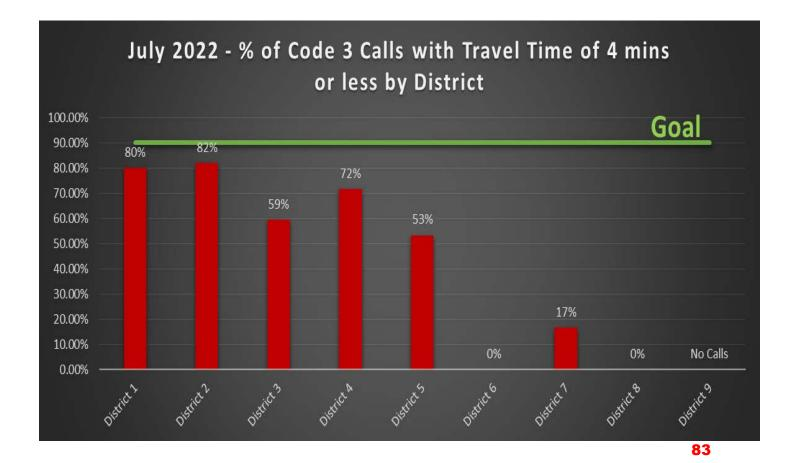
District	Total Number of Calls	Percent of Runs per District	Number of Calls in 5.5 mins or Less	Average FD Response Time Minutes	% in 5.5 min or less	Goal of 90%
District 1	96	30%	80	0:04:07	83%	90%
District 2	89	28%	81	0:04:00	91%	90%
District 3	37	12%	27	0:04:48	73%	90%
District 4	60	19%	47	0:04:41	78%	90%
District 5	15	5%	11	0:05:05	73%	90%
District 6	3	1%	0	0:06:44	0%	90%
District 7	12	4%	3	0:06:46	25%	90%
District 8	5	2%	1	0:06:44	20%	90%
District 9	0	0%	0	0:00:00	No Calls	90%
Department	317	100%	250	0:04:29	79%	90%

July 2022 - % of Code 3 Calls with Fire Dept Response Time of 5.5 mins or less by District



## July 2022 Travel Times by District

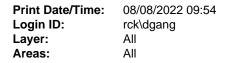
District	Total Number of Calls	Percent of Runs per District	Number of Calls in 4 or Less	Average Travel Time Minutes	% in 4 min or less	Goal of 90%
District 1	96	30%	77	0:03:08	80%	90%
District 2	89	28%	73	0:03:01	82%	90%
District 3	37	12%	22	0:03:48	59%	90%
District 4	60	19%	43	0:03:42	72%	90%
District 5	15	5%	8	0:04:12	53%	90%
District 6	3	1%	0	0:05:35	0%	90%
District 7	12	4%	2	0:05:32	17%	90%
District 8	5	2%	0	0:05:46	0%	90%
District 9	0	0%	0	0:00:00	No Calls	90%
Department	317	100%	225	0:03:29	71%	90%





## **Total Dollar Losses**

July 2022





Rockwall Fire Department

ORI Number: TX504 Incident Type: All Station: All

	Current Month	Last Month	Same Month Last Year	Year To Date	Last Year To Date
Total Property Loss:	\$100,000.00	\$4,000.00	\$23,000.00	\$961,720.00	\$237,350.00
Total Content Loss:	\$25,000.00	\$0.00	\$5,000.00	\$870,000.00	\$84,600.00
Total Property Pre-Incident Value:	\$429,450.00	\$0.00	\$3,000.00	\$60,914,860.00	\$27,606,129.00
Total Contents Pre-Incident Value	\$50,000.00	\$0.00	\$0.00	\$21,790,000.00	\$11,107,699.60
Total Losses:	\$125,000.00	\$4,000.00	\$28,000.00	\$1,831,720.00	\$125,000.00
Total Value:	\$479,450.00	\$.00	\$3,000.00	\$82,704,860.00	\$38,713,828.60

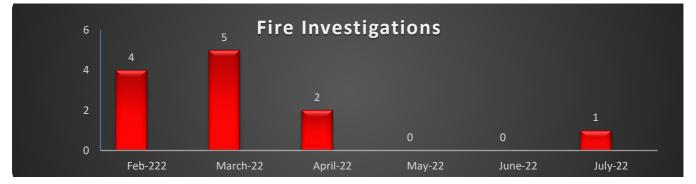
## Fire Prevention, Education, & Investigations Division Monthly Report July 2022
















Monthly Report July 2022





JULY 4TH PARADE AND FIREWORKS 5000 ATTENDEES



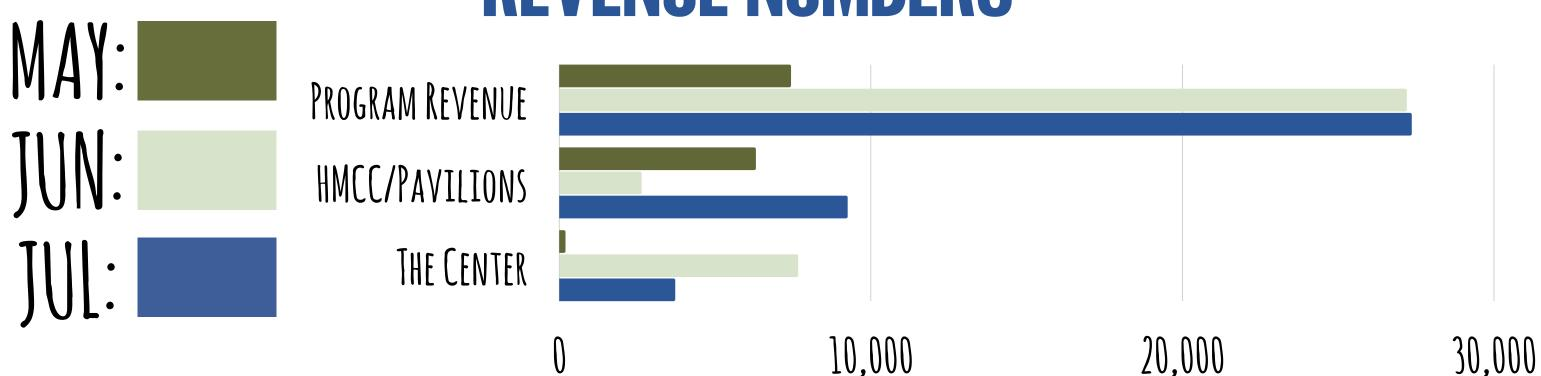


FINAL CONCERT BY THE LAKE OF THE SEASON



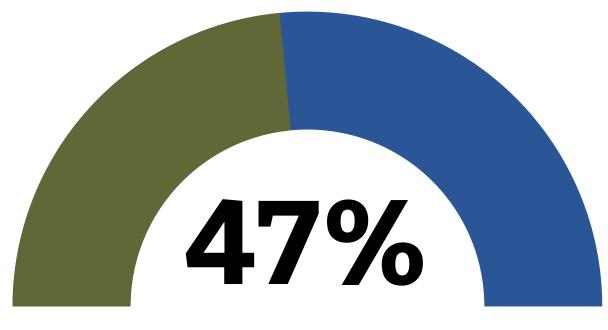
2500 PARTICIPANTS

## **REVENUE NUMBERS**



## Upcoming:


Mother Son Dance Fall RBSL Senior Health Fair Rib Rub, Run and Roll % of Resident Accounts as of July 2022



# PARKS PROJECT UPDATE – JUNE 2022




## SAN JACINTO PLAZA BIKE RACK INSTALL



## EMERALD BAY DREDGING





## HARBOR PARKING LOT PAINTING

## SPLASH PAD OPERATION BUTTON CONVERSION KITS

## **Other Projects**

## LOFLAND PARK MEMORIAL BENCH INSTALL

NEW PARK BUILDING PLANT AND EQUIPMENT STORAGE AREA

## Rockwall Police Department Monthly Activity Report

July-2022

ACTIVITY	CURRENT MONTH	PREVIOUS MONTH	YTD	YTD	YTD %	
	JULY	JUNE	2022	2021	CHANGE	
		PART 1 OFF	FENSES			
Homicide / Manslaughter	0	0	0	0	0.00%	
Sexual Assault	3	1	10	12	-16.67%	
Robbery	0	1	7	3	133.33%	
Aggravated Assault	2	1	18	20	-10.00%	
Burglary	3	6	23	21	9.52%	
Larceny	58	67	411	377	9.02%	
Motor Vehicle Theft	5	9	31	33	-6.06%	
TOTAL PART I	71	85	500	466	7.30%	
TOTAL PART II	112	163	913	851	7.29%	
TOTAL OFFENSES	183	248	1413	1317	7.29%	
	A	ADDITIONAL S	TATISTICS			
FAMILY VIOLENCE	6	6	54	76	-28.95%	
D.W.I.	17	17	110	130	-15.38%	
r		ARRES	TS			
FELONY	20	27	173	162	6.79%	
MISDEMEANOR	55	57	389	332	17.17%	
WARRANT ARREST	8	10	50	53	-5.66%	
JUVENILE	2	6	55	16	243.75%	
TOTAL ARRESTS	85	100	667	563	18.47%	
-		DISPAT	СH			
CALLS FOR SERVICE	2144	2109	13882	14500	-4.26%	
		ACCIDE	NTS			
INJURY	4	2	28	30	-6.67%	
NON-INJURY	83	69	513	485	5.77%	
FATALITY	1	0	2	0	200.00%	
TOTAL	88	71	543	515	5.44%	
FALSE ALARMS						
RESIDENT ALARMS	49	47	318	293	8.53%	
BUSINESS ALARMS	155	168	1079	980	10.10%	
TOTAL FALSE ALARMS	204	215	1397	1273	9.74%	
Estimated Lost Hours	134.64	141.9	922.02	840.18	9.74%	
Estimated Cost	\$3,202.80	\$3,375.50	\$21,932.90	\$19,986.10	9.74%	

## **ROCKWALL NARCOTICS UNIT**

Number of Cases	1					
Arrests	0					
Arrest Warrants	0					
Search Warrants	0					
Seized						
Dangerous drugs/Fentanyl (pills)	500					

÷

## Rockwall Police Department Dispatch and Response Times

July 2022

	Police Department				
Priority 1	Average Response Time	Number of Calls <b>186</b>			
Call to Dispatch	0:00:41				
Call to Arrival % over 7 minutes	0:05:37 23%				
	Average Response Time				
Priority 2	Average Response Time	Number of Calls 712			
Call to Dispatch	0:02:30				
Call to Arrival	0:09:30				
% over 7 minutes	18%				
	Average Response Time				
Priority 3		Number of Calls 72			
Call to Dispatch	0:02:02				
Call to Arrival	0:08:09				
% over 7 minutes	43%				

## Average dispatch response time goals are as follows:

Priority 1: 1 Minute Priority 2: 1 Minute, 30 Seconds

Priority 3: 3 Minutes

## Sales Tax Collections - Rolling 36 Months

	General Fund	TIF		
	Sales Tax	Sales Tax		
Aug-19	1,810,970	29,022		
Sep-19	1,478,622	31,577		
Oct-19	1,565,868	24,818		
Nov-19	1,730,541	21,787		
Dec-19	1,547,746	23,781		
Jan-20	1,365,040	26,330		
Feb-20	2,273,520	27,472		
Mar-20	1,458,193	19,955		
Apr-20	1,292,639	15,829		
May-20	1,605,986	17,538		General Fund Sales Tax
Jun-20	1,345,598	5,881	3,000,000	
Jul-20	1,376,026	13,529	2,500,000	L h
Aug-20	1,979,539	17,706	2,300,000	
Sep-20	1,573,352	12,179	2,000,000	
Oct-20	1,558,570	14,888	1,500,000	
Nov-20	1,989,955	15,299		
Dec-20	1,634,280	14,994	1,000,000	- 10 - 10 - 10 - 10 - 10 - 10 - 10 - 10
Jan-21	1,718,364	13,341	500,000	
Feb-21	2,244,778	14,935		
Mar-21	1,521,031	12,738	-	OCT NOV DEC JAN FEB MAR APR MAY JUN JUL AUG SEP
Apr-21	1,952,165	10,954		2018-19 ■2019-20 ■2020-21 ■2021-22
May-21 Jun-21	2,651,412	18,252 27 72		
Jul-21 Jul-21	2,080,645	27,773 22,940		
Aug-21	1,877,982 1,930,521	22,940 24,860		TIE Salas Tax
Sep-21	1,882,276	24,800	45,000 —	TIF Sales Tax
Oct-21	1,860,016	19,744	43,000	
Nov-21	2,317,862	21,385	35,000 —	
Dec-21	1,963,345	23,464	33,000	
Jan-22	2,040,002	20,495	25,000 —	
Feb-22	2,664,185	23,976	23,000	
Mar-22	1,786,902	21,605	15,000 —	
Apr-22	1,633,850	17,548	13,000	10 10 10 10 10 10 10 1. 10 10 10 10 10
May-22	2,559,349	26,254	5,000 —	10 10 10 10 10 10 10 10 10 10 10 10 10 1
Jun-22	2,050,066	25,127	5,000 —	OCT NOV DEC JAN FEB MAR APR MAY JUN JUL AUG SEP
Jul-22	2,135,457	29,738		■ 2018-19 ■ 2019-20 ■ 2020-21 ■ 2021-22
		· -		

## Notes:

75% of total sales tax collected is deposited to the General Fund each month

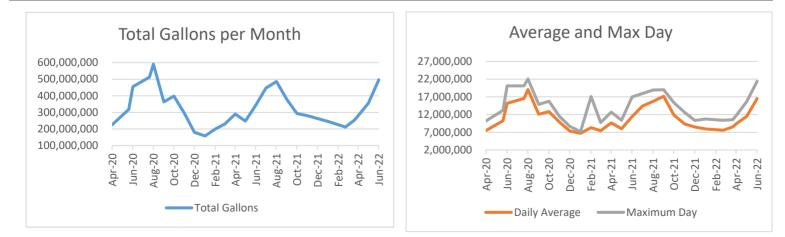
Comptroller tracks sales tax generated in the TIF and reports it monthly

75% of TIF sales tax (city share) is pledged to the TIF

## **Monthly Water Consumption - Rolling 27 Months**

	<b>Total Gallons</b>	Daily Average	<u>Maximum Day</u>
Apr-20	226,508,245	7,550,275	10,263,848
May-20	317,650,425	10,246,788	13,193,218
Jun-20	455,022,410	15,167,411	20,100,668
Jul-20	511,667,880	16,505,415	20,073,454
Aug-20	590,693,550	19,054,630	22,031,522
Sep-20	363,112,688	12,103,756	14,870,959
Oct-20	397,801,934	12,832,320	15,751,199
Nov-20	295,091,494	9,836,383	11,452,738
Dec-20	179,571,968	7,371,629	8,653,526
Jan-21	157,800,928	6,718,182	7,179,987
Feb-21	199,821,312	8,288,901	17,044,360
Mar-21	230,130,315	7,423,560	9,739,996
Apr-21	289,545,756	9,651,525	12,683,656
May-21	247,421,005	7,981,324	10,400,411
Jun-21	342,904,230	11,430,141	16,988,604
Jul-21	446,687,809	14,409,284	17,918,524
Aug-21	486,443,590	15,691,730	18,928,160
Sep-21	377,898,464	17,173,544	19,016,086
Oct-21	293,280,384	11,880,576	15,338,545
Nov-21	280,398,508	9,346,618	12,584,820
Dec-21	262,730,021	8,475,163	10,313,293
Jan-22	245,557,172	7,921,199	10,742,941
Feb-22	211,955,941	7,569,855	10,394,759
Mar-22	256,035,618	8,529,214	10,544,988
Apr-22	281,707,217	9,390,241	11,718,730
May-22	356,050,664	11,485,506	15,634,756
Jun-22	496,374,560	16,545,820	21,414,344

## Source: SCADA Monthly Reports generated at the Water Pump Stations



91